
MAYOR OF LONDON

The Mayor of London's School Air Quality Audit Programme

Oakdale Junior School, London Borough of Redbridge



MAY 2018



Mayor's Foreword

Poor air quality is a major public health issue and cause of inequality in our city. It is shocking that in London alone, air pollution contributes to thousands of early deaths every year, and has been linked to strokes, heart attacks, asthma, dementia and smaller lungs in our children.

We cannot allow this to continue. That is why, since becoming Mayor, I have made tackling poor air quality a priority. That is also why my administration has nearly doubled spending on cleaning up London's toxic air and we are delivering the boldest and most ambitious plan to tackle air quality anywhere in the world.

This includes introducing a new charge on the oldest, most polluting vehicles coming into central London, consulting on expanding the Ultra Low Emission Zone, making buses in London cleaner and greener, and reducing exposure to air pollution around schools.

As part of this, we launched the Mayor's School Air Quality Audit Programme in January 2017, with the aim of reducing emissions and primary school children's exposure to polluted air. I am delighted that this programme has now been completed, with 50 audits undertaken at primary schools located in the most polluted areas of London.

We are confident that implementing the recommendations from these audits will go a long way to delivering cleaner air, reducing health inequalities and, most importantly, improving the health and wellbeing of our children.

But we want to go even further. The implementation of the recommendations and dissemination of this programme offers us an invaluable opportunity to really make a difference. So, I want to see the London boroughs rolling it out to every school located in pollution hot spots.

The audit recommendations for the 50 schools that have already gone through the process are bespoke to each school, and whilst some recommendations will require funding to implement, there will be some that will not; such as changing walking routes to less exposed routes. Each report also contains a tool kit and template that could be used locally by other schools and similar organisations to undertake their own air quality audit.

We understand that schools and boroughs are under enormous financial pressure, which is why I am encouraging boroughs to prioritise funding through their Local Implementation Plan budgets provided by Transport for London (TfL). I am also urging Clinical Commissioning Groups and local businesses to consider setting aside some funding to support the funding of these recommendations.

In addition, we are keen to encourage schools to sign up to TfL's STARS (Sustainable Travel: Active, Responsible, Safe) programme, if they have not already done so. By swapping car journeys for active travel, through STARS, schools can make a real difference to our city and help create healthier streets for Londoners.

Finally, I would like to commend all those involved in the successful delivery of the School Air Quality Audit Programme - the schools, boroughs, consultants and, above all, the school children.

Sadiq Khan

Mayor of London

THE MAYOR OF LONDON'S SCHOOL AIR QUALITY AUDIT PROGRAMME

Oakdale Junior School, London Borough of Redbridge



ACKNOWLEDGEMENTS & CONTRIBUTIONS

Oakdale Junior School – Jennifer Berryman (Head Teacher), Carley Smith (Deputy Head Teacher), Afruza Choudhary (Teacher, School Travel Champion)

London Borough of Redbridge – Julie Smith (Travel Plan Co-ordinator, Smarter Travel Team), Luke Drysdale (Air Quality Officer), Andrew Gillens (Engineer)

MEMBERS OF THE PROGRAMME STEERING GROUP

Annette Figueiredo- Programme Lead, Principal Policy & Programme Officer, Greater London Authority Bruce McVean - Principal Strategy Planner – Walking, Transport for London Oli Turk – Schools and Young People Project Manager, Transport for London Paula Martin- Air Quality Analyst, Transport for London Kate Findlay, City Planner, Transport for London Susan Crisp - Schools Places Strategy Delivery Manager, Greater London Authority Liz Prosser - Senior Project Officer - Healthy Schools London, Greater London Authority Rebecca Roper - Policy & Programme Officer, Greater London Authority Ben Connor - Senior Policy & Programmes Officer, Greater London Authority Sarah Morris- Graduate Intern, Transport for London Robert Sambrooks, Customer Marketing & Behaviour Change Executive, Transport for London

DISCLAIMER

The contents of this report and its recommendations are principally based on the findings of the independent audit as of the date it was undertaken, and may not account for subsequent changes in local policy, conditions and/or circumstances in and/or around the school.

Supplier



Glenn Higgs, Associate Director, Project Director, WSP Matt Croucher, Sustainable Transport, Project Manager, WSP Justin Lingard, Air Quality, WSP Paddy Pope, Sustainable Places & Energy, WSP Tom Holcroft, Senior Transport Planner, Auditor, WSP

COPYRIGHT

Greater London Authority May 2018

Published by Greater London Authority City Hall The Queen's Walk More London London SE1 2AA www.london.gov.uk enquiries 020 7983 4000 minicom 020 7983 4458 ISBN Photographs ©

Copies of this report are available from www.london.gov.uk

CONTENTS

1	INTRODUCTION	1
1.1	BACKGROUND	1
1.2	OBJECTIVES	3
2	AUDIT APPROACH	7
2.1	OVERALL AUDIT APPROACH	7
2.2	AUDIT SCHEDULE - OAKDALE JUNIOR SCHOOL	9
3 (CONTEXT AND INITIATIVES	13
3.1	SCHOOL CONTEXT	13
3.2	PLANNED SCHEMES & RECENT INITIATIVES	17
4	AUDIT FINDINGS: SOURCES OF EMISSIONS & EXPOSURE	21
4.1	INTRODUCTION	21
4.2	AIR QUALITY IN THE SURROUNDING AREA	21
4.3	HIGHWAYS - KEY OBSERVATIONS	24
4.4	SCHOOL GROUNDS / BUILDING - KEY OBSERVATIONS	26
4.5	KEY OBSERVATIONS – SUMMARY OF ISSUES	28
5	RECOMMENDATIONS	31
5.1	DEVELOPING THE RECOMMENDATIONS	31
5.2	KEY RECOMMENDATIONS	40
5.3	PRIORITISED MEASURES FOR THE SCHOOL	41
5.4	STARS ACCREDITATION SCHEME FOR SCHOOLS	42
5.5	HEALTHY SCHOOLS LONDON	43
5.6	AIR QUALITY ALERTS	44
5.7	ENGAGEMENT	45
5.8	FUNDING OPPORTUNITIES	47
5.9	MONITORING	52
6 I	NEXT STEPS	55

TABLES

Table 1 – Audit Details	9
Table 2 – Recommended measures for consideration	33
Table 3 – STARS Scheme Accreditation Requirements	43
FIGURES	
Figure 1 – Overview of Approach	7
Figure 2 – Key elements of the Audit	8
Figure 3 – Outer Context Plan	15
Figure 4 –Inner Context Plan	16
Figure 5 – Localised Air Quality modelling around Oakdale Junior School	21
Figure 6 – Road Transport NO _x Emissions and Volumes	22
Figure 7 – Air Pollution in the surrounding areas	23
Figure 8 – Summary Issues Map	28
Figure 9 – Summary Recommendations Map	40
Figure 10 – Summary of funding opportunities	47

APPENDICES

Appendix A – The Mayor's commitment to improving air quality: Key Documents

Appendix B - Audit template

Appendix C - Engagement material

Appendix D -Toolkit Summary

Chapter 1 – Introduction

1 INTRODUCTION

1.1 BACKGROUND

- 1.1.1. As part of the mayor's ambition to tackle poor air quality, wsp has been commissioned to identify a combination of hard-hitting measures and quick-win solutions to help protect pupils' health from toxic air quality, and examine new ways to lower emissions and exposure to pollution in and around primary schools.
- 1.1.2. The mayor has stated that London is experiencing a 'public health crisis', and that he is committed to improving air quality, particularly for the most vulnerable Londoners. Over 400 primary schools are located in areas which exceed legal pollution limits, and 25% of primary schools are in areas with dangerously high levels of air pollution.
- 1.1.3. Primary school children are amongst the most vulnerable of the at risk groups, as their lungs are still developing, and toxic air can stunt their growth, causing significant health problems in later life.
- 1.1.4. road transport is a major contributor to emissions, and has a significant impact on air quality, accounting for around half of NOx emissions. Whilst private car use is decreasing, congestion is increasing1. Without significant intervention, as the capital grows rapidly these trends are set to continue.



1.1.5. In response the Mayor is implementing a significant programme of measures, including bold proposals to reduce London's deadly air pollution and protect the health and wellbeing of all Londoners, including:

¹ London Assembly, London stalling: Reducing traffic congestion in London, January 2017, Transport for London, Travel in London - Report 9 data, 2017

- The Toxicity Charge (T-Charge) now applies to older, more polluting vehicles in central London, which means that including the Congestion Charge drivers with these vehicles will now pay £21.50 total during peak congestion.
- Cleaning up London's Buses The Mayor is spending more than £300 million to transform London's bus fleet by retrofitting thousands of buses and committing to phase out pure diesel double deck buses from 2018. 12 Low Emission Bus Zones have been announced, two of which have already been delivered, putting the greenest buses on the capital's most polluted routes. The zones are expected to reduce NOx emissions by 84 per cent and thousands of school children in these areas will benefit from cleaner air.
- The Ultra Low Emission Zone (ULEZ) will supersede the T-Charge, and operate 24 hours a day, 7 days a week within the same area as the current Congestion Charging Zone (CCZ), The world's first Ultra Low Emission Zone (ULEZ) is to start 8 April 2019, approximately 17 months earlier than planned, and create stricter emissions standards for diesel vehicles, 24 hours, 7 days a week. Those that do not comply will face a charge. This is expected to reduce harmful NOx (Nitrogen Oxides) emissions by about 50 per cent in central London, 40 per cent in inner London and 30 per cent in outer London.
- Expanding the ULEZ and tightening the Low Emission Zone (LEZ) As part of the Mayor's pledge to help improve air quality and health for all Londoners, he is also proposing to make the London-wide Low Emission Zone (LEZ) stronger, and expand the Ultra Low Emission Zone (ULEZ) requirements for vehicles. This involves introducing a Euro 6 emissions standard London-wide for heavy duty vehicles (i.e. buses, coaches, Heavy Goods Vehicles (HGVs) vehicles) from 26 October 2020, and expanding the ULEZ for light duty vehicles (i.e. cars, vans and motorcycles) so that all vehicles are subject to emissions standards within an area roughly bounded by the North and South Circular Roads from 25 October 2021. The introduction and expansion of the ULEZ, and tightening of the LEZ standards, is forecast to result in a significant reduction in NOx emissions across London.
- London's taxis New taxis licensed after 1 January 2018 will need to be zero emission capable to help clean up London's dirty air, with new 'zero emission' ranks for drivers who pioneer green technology alongside a network of rapid electric charge points.
- Low emission neighbourhoods five low emission neighbourhoods have been founded across London to pioneer bold new measures to promote the use of low emission vehicles and improve local air quality, including low emission vehicle only streets, measures to promote deliveries by cycle cargo bikes and low emission vehicles, and bold proposals to promote walking and cycling.
- The London Environment Strategy is a bold and ambitious strategy, with a particular focus on air quality. The strategy was consulted on in 2017 and will be published in 2018, and seeks to address the most urgent environmental challenges facing our London, to safeguard its environment over the longer term. This will be the first strategy to bring together approaches to every aspect of London's environment, including: air quality, green infrastructure, climate change mitigation and energy, waste, adapting to climate change and ambient noise. To make the Mayor's vision of transforming the city's environment a reality, this strategy establishes some key aims for London, which include having the best air quality of any major city, making more than half of London's area green and for tree, canopy cover to increase by ten per cent by 2050, and making London a zero carbon city by 2050, with energy efficient buildings, clean transport and clean energy.

- The Draft London Plan published in November 2017, places a considerable emphasis on air quality, with policy S|1 stating that London's air quality should be significantly improved, and exposure to poor air quality, especially for vulnerable people, should be reduced. The aim of this policy is to ensure that new developments are designed and built, as far as is possible, to improve local air quality and reduce the extent to which the public are exposed to poor air quality. This means that new developments, as a minimum, must not cause new exceedances of legal air quality standards, or delay the date at which compliance will be achieved in areas that are currently in exceedance of legal limits. Where legal limits are already met, or are predicted to be met at the time of completion, new developments must endeavour to maintain the best ambient air quality compatible with sustainable development principles. The draft London plan also highlights the importance of creating new, accessible green open space, particularly in areas where this access is lacking. The Mayor is providing funding through his Greener City Fund to create and improve green spaces and to plant trees, including in schools. A proposed new Urban Greening Factor seeks to encourage major new developments to contribute to the greening of London by incorporating measures such as green roofs, tree planting and green walls.
- Healthy Streets Approach the Mayor is embedding the 'Healthy Streets' approach in transport strategy. This promotes a holistic approach that can fulfill multiple objectives such as improving the health, liveability, social cohesion and economic prosperity of an area.
- The Mayor's Transport Strategy 2018 The Mayor has set out ambitious plans to improve transport in London over the next 25 years in his draft Transport Strategy, which will act as the backbone of transport planning across London, helping to deliver The Mayor's ambition for 80% of trips in London to be made on foot, by cycle or using public transport by 2041. It includes record investment in new and improved rail, tube and bus services, an unprecedented focus on walking and cycling, and a commitment to make the entire transport system zero-emission by 2050.
- 1.1.6. These measures in combination will dramatically improve London's air quality. However, the Mayor also wanted to take early action at 50 primary schools located in areas with some of the highest air pollution levels, so has provided £250k funding to commission The Mayor of London's School Air Quality Audits programme, to identify *hard-hitting measures* to minimise the impacts of toxic air on primary school children in some of the worse affected areas across London. This is both in terms of *reducing the sources* of harmful emissions, as well as *reducing the exposure* to these emissions. The aim is to establish a robust process and toolkit of measures, which the London boroughs and primary schools can roll out, so that every school that is located in an area of high pollution can benefit from this approach.

1.2 OBJECTIVES

- 1.2.1. The key objectives of the Mayor of London's School Air Quality Audit Programme is to:
 - Identify the sources of outdoor air quality and potential exposure by primary school children at the school and their surrounding catchment areas, and potential indoor exposure through the internal audits.
 - Identify, evaluate and recommend a combination of hard hitting measures and pragmatic approaches, both within and around the school that will help a borough to reduce emissions or reduce primary school children's exposure to poor air quality at those sites, which could be delivered as part of the boroughs' Local Implementation Plan (LIP) funding schemes, as well as

- other sources of funding such Clinical Commissioning Groups, local businesses and charitable trusts.
- Engage school communities to educate stakeholders about the impacts of air pollution and contribute towards activities, initiatives and policies that the primary school community could implement.
- Engage eligible London boroughs and other relevant stakeholders to inform the feasibility of the proposed recommendations.
- Provide recommendations for the boroughs' consideration and future implementation, and wider dissemination.

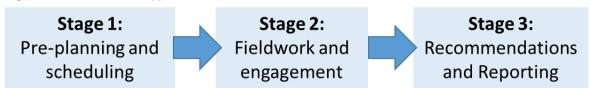
Chapter 2 – Audit Approach

2 AUDIT APPROACH

2.1 OVERALL AUDIT APPROACH

2.1.1. The Mayor of London's School Air Quality Audits follow a structured approach, Figure 1.

Figure 1 – Overview of Approach



- 2.1.2. Each audits consists of broadly three key stages:
 - Stage 1: Pre-planning and scheduling
 - Stage 2: Fieldwork and engagement
 - Stage 3: Recommendations and Reporting

Pre-planning and scheduling

- 2.1.3. The borough air quality primary contacts were contacted by the lead Auditor, and mutually available potential dates for the audit were agreed. The borough then introduced the auditor to the school, and a schedule for the tasks to be undertaken was agreed to fit in with the operations of the school and availability of key staff contributing to the audit.
- 2.1.4. Prior to the audit air quality modelling was undertaken for the area around the school, with an assessment of the contribution to emissions made by each vehicle type on the roads around the school.
- 2.1.5. A desktop review of the local areas around the school site, and the wider catchment was also undertaken, to highlight key features for the auditor to assess further on site. This includes sources of pollution, causes of exposure, and notable features in the local area which may have a bearing on the potential mitigation measures (i.e. bus routes, pedestrian crossing locations, nearby construction sites, physical barriers such as railways or rivers). The school's STARS² travel plan progress was also reviewed for reference ahead of the audits. Engagement materials were developed for use in delivering bespoke awareness raising interactive presentations to the children. A toolkit of measures for addressing air quality issues was developed for use in informing our recommendations for each school.

Fieldwork and engagement

2.1.6. The approach taken in carrying out the audit comprised of several elements, including a visit to the school by the WSP auditor and officers at the borough who deal with air quality, transport planning and school travel. A key element of the audits was to capture the views of school staff, wider school community and relevant borough officers, in understanding operational considerations, behavioural

² STARS is TfL's accreditation scheme for London schools and nurseries, promoting travel to school sustainably, actively, responsibly and safely by championing walking, scooting and cycling.

traits and recent history of the school. As such, we proposed a three-fold approach summarised below:

Figure 2 - Key elements of the Audit

PART 1

Site walk with borough officers and a member of school staff, during peak arrival / departure times

PART 2

Brainstorming workshop at the school with key staff from the school, recapping the issues and discussing potential solutions.

PART 3

Interactive classroom emissions awareness raising talk at the school.

- 2.1.7. Initial observations and site familiarisation were undertaken by the auditor prior to the school opening. This allowed us to sense check the context maps compiled initially from desktop assessments. Observations with the borough officers and school staff were then undertaken throughout the period of drop-off and waiting activity, prior to the school gates opening, until parents have dispersed. During this critical period the auditor captured as much information as possible on activity in and around the school, with comprehensive photo records and discussions with the school staff to capture issues which often occur but were not evident during our observations. The external observations were then followed by a walk around the school building and grounds to enable the auditor to familiarise themselves with its layout, and the proximity of classrooms, nurseries, playgrounds etc to areas of poor air quality.
- 2.1.8. A brainstorming session was then undertaken, with key staff from the school and the borough officers in attendance. This session served several functions. It enabled the auditor to capture additional information on other issues and concerns not observed directly, and additional information on issues such as whether there are any plans for extensions or additional pupil intake for example. Whilst from the borough officers we were able to establish what planned or committed development is nearby, proposed or previously considered transport schemes etc. We then discussed a range of potential measures to address the issues discussed and collected feedback and suggestions from the borough and school representatives to inform the recommended measures.
- 2.1.9. An interactive and bespoke engagement activity was then delivered to a school class, using presentation slides to raise awareness of air pollution, its causes, its health impacts, areas of pollution near the school and a range of measures to reduce air pollution. An audit of the building was then undertaken with the assistance of the facilities manager, including a review of the school's boilers, their flues, the ventilation systems and kitchen extraction.

2.2 AUDIT SCHEDULE - OAKDALE JUNIOR SCHOOL

2.2.1. Table 1 provides further detail of the audit schedule and key participants from the school and borough.

Table 1 - Audit Details

Date of Audit	Tuesday 12 th December 2017		
School Representatives	Jennifer Berryman (Head Teacher), Carley Smith (Deputy Head Teacher), Afruza Choudhary (Teacher, School Travel Champion)		
Borough Representatives	Julie Smith (Travel Plan Co-ordinator, Smarter Travel Team), Luke Drysdale (Air Quality Officer), Andrew Gillens (Engineer)		
WSP Auditor	Tom Holcroft		
	Timings	Description	
	0800 – 0830hrs	Initial observations of surrounding area	
		and site familiarisation by WSP auditor	
	0830 - 0900hrs	Site walk during peak arrival time	
	0900 – 0930hrs	Internal site walk to appreciate the layout	
Itinerary		of the building / playgrounds	
	0930 – 1100hrs	Brainstorming Workshop	
	1100 – 1130hrs	Engagement activity – interactive	
		presentation at school class	
	1130 – 1200hrs	Internal audit of building and school	
		grounds	

Recommendations and Reporting

2.2.20. The auditor reviewed the findings of the audit and preparatory assessments, with the specialist support of air quality, transport planning and buildings specialists, to develop advice and recommendations, based on a toolkit of best practice measures and case study examples.

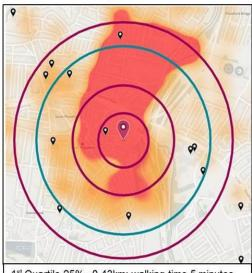
Chapter 3 – Context and Initiatives

3 CONTEXT AND INITIATIVES

3.1 SCHOOL CONTEXT

Borough: Redbridge Address: Oakdale Road, E18 1JX Pupil Numbers: 350 Approximately Gender Type Primary Mixed Community 55% How do pupils currently travel to / from School? 27% Walking 10% Other 5% Cycle 3% Car Public How do staff currently travel to / from the School? **Transport**

What is the catchment area for the school and how long would it take for pupils to walk to / from the School?



1st Quartile 25% - 0.43km; walking time 5 minutes 2nd Quartile 50% - 0.87km; walking time 11 minutes 3rd Quartile 75% - 1.87km; walking time 23 minutes Mean – 1.49km; walking time 19 minutes

5% of staff said they cycle; 5% car share to / from school and 8% park and stride.

25% of staff stated that they drive to / from school

25% of staff said they walk

33% of staff said they use public transport

The map to the left confirms that half of the pupils can travel to / from school within a 11 minute walk, and 75% within a 23 minute walk. The average walking time for pupils is 19 minutes.

- 3.1.1. The Oakdale Junior School is located in North East London and sits within the Borough of Redbridge. The only entrance for both pedestrians and vehicles is on Oakdale Road.
- 3.1.2. Approximately 46,000 vehicles per day travel on the core roads within a 200m radius of the school³. This is within the upper quartile in terms of traffic volumes amongst of the 50 schools assessed as part of this programme
- 3.1.3. The desktop review and subsequent discussions with the school confirmed that the majority of pupils currently walk, cycle or scoot to school (78%). 19% come to/from school by car (14% of these classify themselves as 'Park and Stride' with 1% classifying themselves as 'Car Share'). 3% of pupils come to school by public transport.
- 3.1.4. The travelling to / from the school via sustainable means also applies to school staff, with 33% of staff members travelling via public transport and 25% on foot, indicating that they live within relatively close proximity of the school.
- 3.1.5. Although relatively few pupils get dropped off/picked up on Oakdale Road (5%), even just a few cars can be disruptive as the road is effectively a dead end where the school entrance is, and Oakdale Road is narrow too.
- 3.1.6. The subsequent two pages illustrates the inner and outer context plans for the school that provides detail on the main access (both pedestrian and vehicular) to the school, the location of the playgrounds where children are most exposed to air pollution, as well as bus routes in the near vicinity of the school and the catchment area for the school.

³ The traffic flows and vehicles splits presented are based on the average number of vehicles on each LAEI modelled road link within 200m radius of the school in the LAEI 2013 base.

Figure 3 – Outer Context Plan

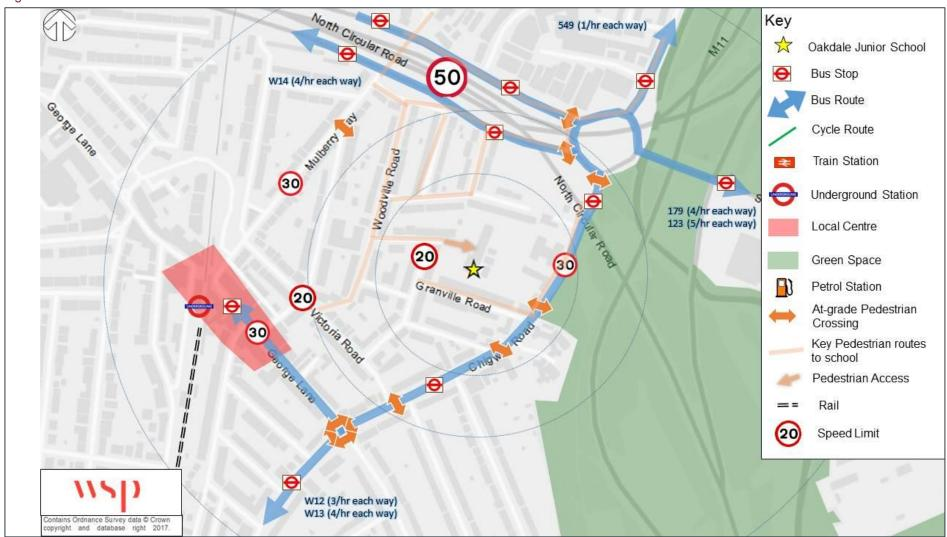


Figure 4 –Inner Context Plan



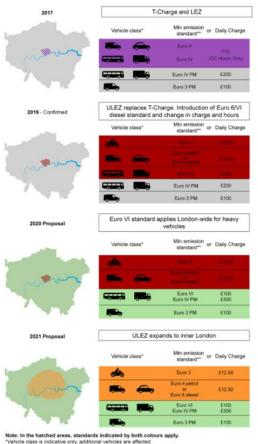
3.2 PLANNED SCHEMES & RECENT INITIATIVES

3.2.1. Whilst there are no major developments planned within the immediate locality of the school, a number of notable transport schemes which are part of London-wide programmes were highlighted that will have a significant bearing on the air quality around the school, these include:

WIDER SCHEMES

ULTRA LOW EMISSION ZONE (ULEZ) AND LOW EMISSION ZONE (LEZ)

- 3.2.2. The ULEZ will operate 24 hours a day, 7 days a week within the same area as the current
 - Congestion Charging Zone (CCZ), and comes into force on 8th April 2019. The introduction of the ULEZ will reduce exhaust emissions of NO_2 and particulate matter PM_{10} and $PM_{2.5}$. In 2019, all cars, motorcycles, vans, minibuses, buses, coaches and heavy goods vehicles (HGVs) will need to meet exhaust emission standards, or pay a daily charge. In the case of petrol cars and vans this means Euro 4, and Euro 6 for diesels. HGVs and coaches are also Euro 6.
- 3.2.3. As part of the Mayor's pledge to help improve air quality and health for all Londoners, he is proposing to make the London-wide Low Emission Zone (LEZ) stronger and expand the Ultra Low Emission Zone (ULEZ). This involves introducing a Euro VI emissions standard London-wide for heavy duty vehicles (buses, coaches, Heavy Goods Vehicles (HGVs) and other specialist heavy vehicles) from 26 October 2020 and expanding the ULEZ for light duty vehicles (such as cars, vans and motorcycles) so that all vehicles are subject to emissions standards within an area roughly bounded by the North and South Circular Roads from 25 October 2021.



3.2.4. The introduction and expansion of the ULEZ, and tightening of the LEZ standards, is forecast to result in a 19% reduction in NO_x emissions in the London borough of Redbridge by 2020.

SCHOOL STARS ACTIVITIES

- 3.2.5. STARS (Sustainable Travel: Active, Responsible, Safe), is TfL's accreditation scheme for London schools and nurseries, to inspire young Londoners to travel to school sustainably, actively, responsibly and safely by championing walking, scooting and cycling.
- 3.2.6. As part of the STARS scheme schools receive bespoke guidance from the borough, high quality on-line resources with over 120 activity cards, access to a London-wide community of schools, priority access to funding, accreditation and recognition .



- 3.2.7. The Oakdale Junior Primary School holds Gold status of the STARS programme as of September 2017, and has been active in undertaking range of STARS activities, supported by the borough's school travel plan programme, with the following recorded since November 2015:
 - Travel Activity: walk to school week, car free zone, scooter parking installed, car sharing promotion, park and stride, step counting week, personal safety promotion, car-free days, walking trips, walk to school month, walk once a week, junior travel ambassador scheme, public transport promotion, Dr Bike
 - Supporting Activity: senior management and school governor involvement, local community involvement, environmental benefits of active travel, other curriculum activity, communicating with parents/carers, attend a TfL borough or school travel event, theatre in education, local authority funding, parent/carer involvement, publicity within the local community, school active travel policy, staff involvement in active travel.
- 3.2.8. Oakdale Junior School's Gold STARS accreditation shows outstanding commitment to improving sustainable mode shares, improving the health of its pupils and improving air quality. In particular, measures such as 'park and stride', 'public transport promotion', the 'junior travel ambassador scheme' and the installation of scooter parking show that the school takes air quality issues seriously and is committed to reducing air pollution as much as possible.

HEALTHY SCHOOLS LONDON ACCREDITATION

3.2.9. Healthy Schools London is a programme that supports London's schools to provide an environment and culture that helps their pupils grow to be healthy, happy and therefore



HEALTHY SCHOOLS LONDON

- good learners. This programme supports schools as they work through an award scheme (sponsored by the Mayor of London), with a network of local coordinators, and a range of resources, tools and advice provided through this website and regular workshops for schools.
- 3.2.10. Oakdale Junior School is already registered, with **bronze accreditation** status. This is further evidence that the school is already well engaged in addressing transport issues and improving air quality.

Chapter 4 – Audit Findings: Sources of Emissions and Exposure

4 AUDIT FINDINGS: SOURCES OF EMISSIONS & EXPOSURE

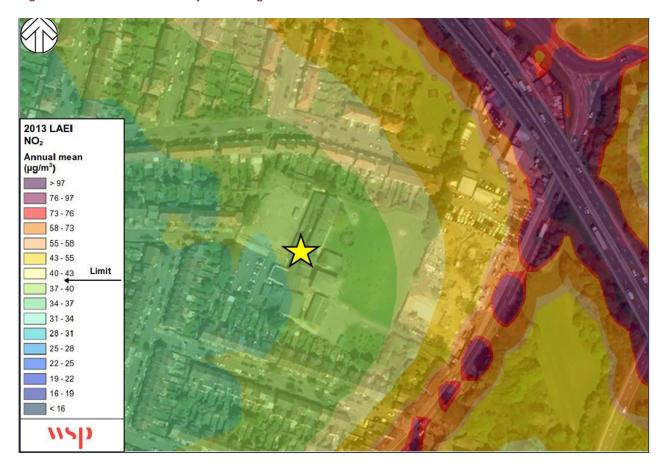
4.1 INTRODUCTION

- 4.1.1. The audit findings are summarised in this chapter as follows:
 - Air quality data
 - Observed issues, emission sources and/or exposure:
 - Highways
 - School grounds and buildings

4.2 AIR QUALITY IN THE SURROUNDING AREA

- 4.2.1. The air quality data used to assess the pollution climate immediately around each school has used a combination of modelled and measured data. Modelled baseline NO₂ annual mean concentrations have been taken from the 2013 London Atmospheric Emissions Inventory (LAEI) model. NO₂ measurements have been derived for the past ten years (2006-16) for the closest monitoring site to the school from a combination of measurements taken from the London Air Quality Network (LAQN) and Local Authority diffusion tube sites, where available.
- 4.2.2. Briefly, the LAEI model provides mapped annual mean NO_x, NO₂, PM₁₀ and PM_{2.5} concentrations on a 20m x 20m basis for the whole of London from a base-year of 2013 for 2020, 2025 and 2030. The LAEI uses air pollution emission estimates from a wide range of sources including transport, industrial, domestic and commercial combustion, agriculture and long-range transport using the

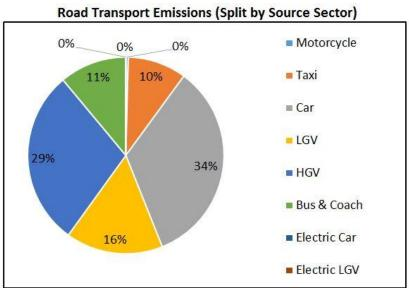
Figure 5 – Localised Air Quality modelling around Oakdale Junior School



most up-to-date activity data, emission factors and projection factors. Figure 5 shows the 2013 LAEI baseline annual mean NO₂ concentrations within the vicinity of Oakdale Junior School in Redbridge. The contours (changes in colours) show how the pollution gradient changes, with distance, away from the heavily trafficked North Circular Road (A406). NO₂ concentrations are predicted to be higher along the eastern boundary of the school, which is closest to the main road.

4.2.3. Nearly 50% of NO_x emissions in London are from road transport. Vehicle emissions data for the LAEI modelled road links within 200m of the school, split by source, have been analysed to identify the key sources contributing to NO₂ in the vicinity of the school. The pie chart below shows that HGVs account for 5% of the total traffic but contribute 29% of the transport related NO_x emissions locally. Similarly, just 1% of local traffic is buses and coaches but they contribute 11% of the total local transport-related NO_x emissions. There are a significant number of taxis in the area too, also contributing 10% of local transport-related NO_x emissions.

Figure 6 – Road Transport NO_x Emissions and Volumes



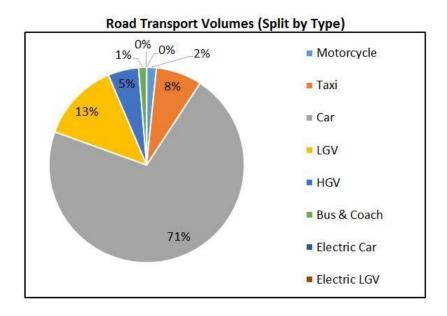




Figure 7 – Air Pollution in the surrounding areas

Note: Part A and B Processes include regulated industrial installations that have the potential to cause pollution and are required to have an Environmental Permit to operate, including facilities which carry out industrial processes, waste activities, mobile plant and solvent emission activities.

4.3 HIGHWAYS – KEY OBSERVATIONS

- 4.3.1. There is only one entrance to the school, for both cars and pedestrians. This is at the end of Oakdale Road at the west of the school site. The rest of the school site is surrounded by residential developments. Beyond these developments are major roads: the A406 North Circular and the M11, which are raised, and the A1400 Southend Rd and A113 Chigwell Rd which meet at Charlie Brown's roundabout. There is also a vehicle rental centre to the northeast of the site. There is an unused gate at the east of the site, which joins the school field to Chigwell Road via a path.
- 4.3.2. Over half of pupils walk, cycle or scoot to the school. A few (3%) use the bus, walking up Granville Road from the stop on Chigwell Road or up Thornwood Close from the stop on Southend Road. Some children live north of the North Circular and come under the pedestrian subway and down Woodville Road. All walking routes ultimately come down Oakdale Road.
- 4.3.3. 5% of pupils are recorded as coming by car, with another 14% classing their travel as park and stride. A significant number of families park the other side of the A406 and walk their children under the pedestrian subway. Many do this to avoid the congestion on Oakdale Rd.
- 4.3.4. A significant number of cars come down Oakdale Road to pick-up/drop-off. Many of these cars perform u-turns at the end of Oakdale Road, outside the school, blocking the entrance. Some cars idle here too. As this is also the pedestrian entrance, both staff and parents have road safety concerns about this behaviour. There are staff outside during drop-off and pick-up to stop children walking in the road. Residents complain about drivers parking illegally in their parking bays during drop-off and pick-up. Traffic wardens come to Oakdale Road occasionally, but this does not deter drivers from the bad behaviour as fines are rarely issued. There is lots of congestion in the drop-off/pick-up periods as the road is narrow and effectively a dead end. Parents who drive to Oakdale Road are usually continuing on to work. Some parents drive and drop their kids off at around 8am at the breakfast club at these times residents' parking restrictions are not yet in force.
- 4.3.5. It is however recognised that the travel to school by car activity is only a small contributor to overall poor air quality around the school, and that the majority of air pollution in this location will be associated with wider background emissions.
- 4.3.6. The network of local streets around the school all have a speed limit of 20mph. There are speed cushions in the area, put in for road safety reasons, but these are under consideration to be removed for air quality reasons. There are also plans to investigate a potential rat run on a street close to the school.
- 4.3.7. Parents are concerned about Charlie Brown's roundabout, after a parent was killed in a traffic accident there in 2016. The council are planning to improve pedestrian facilities at the crossing to tackle this road safety issue.

Summary - Key Issues

- Exposure on walking routes, including for those who park and stride
- Road safety and idling on Oakdale Road



Oakdale Road approach to school. A rubbish collection vehicle can be seen turning left.



Oakdale Road as viewed from school entrance, with four parking spaces and speed cushion (cars turn around here)



Informal crossing on approach to pedestrian subway (with 'stop look listen')



Pedestrian subway under the North Circular (and Southend Avenue)



Oakdale Infants' School (partnered with Oakdale Junior School) (at other end of Oakdale Road)



Charlie Brown's Roundabout (North Circular and M11 overhead)

4.4 SCHOOL GROUNDS / BUILDING - KEY OBSERVATIONS

- 4.4.1. Most of the school is one main building in the centre of the site. There is a playground and a staff car park to the west of this building. To the east are three smaller buildings (an art block, the 'new block' and a small swimming pool) which are surrounded by a large school field.
- 4.4.2. Part of the main building is a children's centre run by the local authority, but it is only used two half-days per week. It has its own play area which fronts onto the staff car park.
- 4.4.3. The current swimming pool building is rudimentary and so the pool can only be used in the summer. There are plans to build a new building around the swimming pool so that it can be used all year, possibly also by other schools. There is currently no plan for the impact that potential additional traffic generated by this might have.
- 4.4.4. Children spend lots of time outside: 45 minutes at lunch and 15 minutes at morning break, with one hour per week of P.E. In addition, outside play is always an option during after school club and there are football and rugby clubs throughout the day. The school has a soft opening at 8.45am and at 8.55am. There is a breakfast club from 8:00am, which 20 children attend (it is at capacity). 15 children come for pre-school sports clubs, also starting at 8:00am.
- 4.4.5. There is sufficient cycle and scooter parking on site. There is also a shipping container on site which contains bikes which are used for bikeability training.
- 4.4.6. The main building is heated by two gas boilers in a central plant room. The boilers date from 1990 and the pipework and radiators are also old. It takes a long time for the side of the building further from the plant room to heat. Standalone heaters are sometimes used to heat cold rooms. The upstairs classrooms in the main building get hot sometimes and the windows are opened. Doors are often opened for ventilation. There is air conditioning in one room, the 'Learning Zone' room. This room used to be an IT room, but computers were removed and half of the room is now a small library, so the air conditioning is rarely used, even in summer.
- 4.4.7. The 'new block', to the east of the main building contains some additional classrooms and is heated by its own boiler. The flue for this boiler is poorly located: it is two metres above the ground and goes out onto the field.

Summary - Key Issues

- The heating system in the main building is inefficient and some classrooms are too hot. This means that windows must be opened to regulate temperature, possibly increasing exposure to air pollution areas. This may also require longer run times of the boilers, a further source of local emissions
- The 'new block' flue is low level and goes out onto the school field, where children play



Back of main building and art block



Back of main building and art block



View of recently built flats from the school field (these shield the school from the North Circular)



Scooter parking (there is another shelter for cycles)



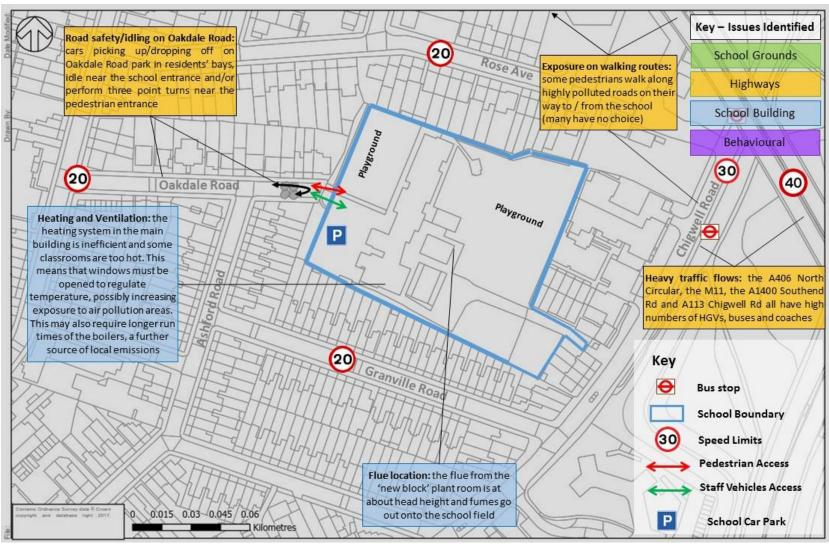
Unused eastern entrance to the school site (connects Chigwell Rd to the school field)



Children's Centre play area (fronts onto the staff / visitor car park

4.5 KEY OBSERVATIONS – SUMMARY OF ISSUES

Figure 8 - Summary Issues Map



Chapter 5 – Recommendations

5 RECOMMENDATIONS

5.1 DEVELOPING THE RECOMMENDATIONS

- 5.1.1. Based on the preceding desktop research, site audits and stakeholder feedback, a range of recommended measures and initiatives have been identified to deliver air quality improvements and reduced exposure to air pollution. The recommendations will not in themselves solve the air quality problem, but will each contribute directly or indirectly to helping improve the situation in and around the schools.
- 5.1.2. These recommendations are drawn from a comprehensive School Air Quality Audit Toolkit of Measures, researched and developed as part of the Mayor's Air Quality Audits project (see Appendix D for further details). The toolkit has been compiled from a review of best practice approaches and new technologies, including both well established and simple measures, and more innovative or harder hitting measures. The measures include both physical measures and softer behavioural measures.
- 5.1.3. The characteristics of the local area, school site and school building have then been accounted for in identifying and tailoring a suitable package of measures to address the issues identified in causing sources of pollution or exposure to air pollution. These recommendations have also sought to be cognisant of any relevant existing plans for the local and wider area around the school (see Section 3.2).
- 5.1.4. A key facet of this approach, and the palette of measures from which measures were identified, is that they represent a holistic approach, as promoted by the Healthy Streets approach, in seeking to address a broad range of factors which each influence how streets are used, how people travel and consequently how clean the air is in and around the school. As such whilst a number of measures are less directly related to air quality, they were felt to offer the potential for contribute indirectly, for example through creating a better and safer environment for travelling by sustainable modes.
- 5.1.5. Table 2 on the following page sets out the list of recommendations. For the purposes of this assessment they have been categorised as proposals associated with either Highways, school grounds or school building. In order to enable comparison of each measure, and to assist the school, borough and other stakeholders, in determining which measures to prioritise, each has been assessed against a series of key criteria:
 - Potential Air Quality Improvement
 - Low nominal measureable change but a tangible reduction in sources or exposure
 - Medium a small measurable change in air quality
 - High a large measureable improvement in air quality
 - Wider Benefits
 - Such as improved safety, visual amenity, child health and welfare, improve learning environments, costs savings, promotion of sustainable transport, contributes to STARS or Healthy Schools London.
 - Cost (Note these reflect the overall costs, but these may vary amongst difference stakeholders).

100k

• Low - <£10k

Medium - £10k-

High - >100k

- Deliverability
 - Quick Win readily deliverable within 12 months

- Medium term deliverable within 1-3 years
- Longer term only deliverable in the longer term (i.e. over 3 years)
- Stakeholder Support
 - Low likely to be significant objections which could delay/prevent the scheme
 - Medium may be some objections and will require consultation but not significant delays
 - High likely to have strong support from key stakeholders
- 5.1.6. These are high level comparative analyses intended to offer a means of considering the recommendations against one another in relative terms. Further more detailed research and options development would be required to quantify these recommendations in greater detail, such as would be undertaken in a subsequent feasibility study. The implementation of the measures will be dependent on securing funding to enable delivery over time (see section 5.8), as well as undertaking feasibility assessments and scheme prioritisation.

Table 2 – Recommended measures for consideration

Mod	asure	Description	Purpose		tial Air Qua vement	lity	Wider Benefits	Cost			Deliver	ability		Expe Supp	cted Stakel ort	nolder
IVIC	asure	Description	T uipose	Low	Medium	High	Wider Deficition	Low	Medium	High	Quick Win	Medium Term	Long Term	Low	Medium	High
Hig	hway (Key Stake	eholder: Borough)														
1	Anti-Idling	Redbridge are in the process of adopting the legislation that will allow them to fine idling drivers. This is part of Redbridge's Air Quality Action Plan. The public will be able to comment on the proposals in 2018 once the council has published its draft air quality action plan for consultation. At the school, the measures would be: signage at the front of the schools, banner and awareness raising to launch, and enforcement.	Reduce sources and exposure	x			Supports STARS and HSL objectives	X			Х					X
2	Enforcement of Parking Restrictions	Currently, many parents park in residents' bays while dropping off / waiting to picking up children. Increased, more rigorous enforcement of the parking restrictions on Oakdale Road might discourage them from doing so, and/or driving so close to the school in the first place. This would also improve the school's relationship with the local community.	Reduce sources and exposure	Х			Road safety	X			X				X	
3	Collapsible Bollard(s) (just east of the Oakdale Road / Ashford Road junction)	Some of the parents who drive to/from Oakdale Road in the morning, especially latecomers, perform three-point turns outside the school entrance. There are road safety issues associated with this, as there are lots of children walking in this area (the only pedestrian entrance is here). Installing one or more collapsible bollards at the end of Oakdale Road, by the school entrance, would prevent drivers from doing three point turns here. This could be manually operated by a member of staff, allowing continued access to the school for those who need it. This measure has been successful at a number of schools, including St. Joseph's school in Camden.	Reduce exposure to emissions	X			Road safety Child health and welfare	X			X				X	
4	Tackling Rat Running in the Area	The borough are looking at rat-running in the area and potential schemes to reduce through traffic. The borough should continue to investigate the scope for this and potential	Reduce emissions at source	Х			Road safety		Х			Х			Х	

Me	asure	Description	Purpose		tial Air Qual vement	ity	Wider Benefits	Cost			Deliver	ability		Exped	cted Staker ort	nolder
IVIC	adure	Besonption	T dipose	Low	Medium	High	Wider Benefits	Low	Medium	High	Quick Win	Medium Term	Long Term	Low	Medium	High
		traffic management solutions as part of a wider area review.	Improve local conditions													
5	Walking Route Maps / Leaflets	Regardless of exposure on the school site, pupils are still exposed to polluted streets while walking to/from the school. Walking along Southend Road and Chigwell Road in particular should be avoided as much as is possible. We recommend creating maps of the least polluted streets, distributing these to families and encouraging them to walk along these where possible. This should be done in conjunction with leaflets raising awareness about the science behind air pollution and its effects.	Reduce exposure to emissions	x			Promotion of active/sustainable transport Supports STARS objectives Engagement with school community	. X			. ×					. X
. 6	. Future planning conditions - construction/ freight traffic	In future, freight/construction vehicles associated with new developments can be required to use only Euro 6 compliant vehicles, and ULEVs as they become available, with consolidation of trips and retiming of deliveries to off-peak periods as part planning permissions.	. Reduce sources and exposure		. X		Promotion of sustainable transport Road safety	. X					. X		. X	
. 7	. Construction sites compliance	Construction sites are required to comply with certain conditions to be granted planning permission. For example, they are required to capture as many as possible of the particulates that are created as a result of their processes. The school/borough can hold any future construction sites in the area to account if they are not complying with their conditions. For more advice on this, the school should speak to council planning officers. This could also be a STARS 'Partnership Activity'.	. Reduce emissions at source	. ×			Supports STARS objectives	. X			. X					. X
. 8	. Healthy Streets approach, sustainable transport and roadspace reallocation from	Promote the Mayor of London's Healthy Streets approach which aims to improve air quality, re duce congestion and help make London's diverse neighbourhoods greener, healthier and more attractive places to live, work, play and do business. Take a proactive role in endorsing the approach and supporting these initiatives.	. Reduce sources and exposure			. X	Promotion of sustainable travel			. X			. X		. ×	

Mod	asure	Description	Purpose		itial Air Qua vement	lity	Wider Benefits	Cost			Deliver	ability		Expe	cted Staker ort	older
IVIE	suie	Description	ruipose	Low	Medium	High	Wider Deficition	Low	Medium	High	Quick Win	Medium Term	Long Term	Low	Medium	High
	vehicular traffic															
. 9	. Additional parking charges for more polluting vehicles	Consider introducing surcharges on top of existing parking charges for more polluting vehicles. A trial in Westminster found that the number of dirtier diesel vehicles using the parking bays dropped by 12%. Camden and Islington are also looking to introduce a similar scheme.	. Reduce sources and exposure			. x			. X			. X		. x		
Hig	hway (Key Stak	keholder: TfL)														
. 10	. Ultra-Low Emission Zone	The introduction of the ULEZ in central London in April 2019 and the proposed expansion of the ULEZ up to the North/South circular for all vehicles and the tightened emission standards for the Low Emission Zone for buses, coaches and lorries across the whole of London (subject to consultation) will significantly improve air quality. Key Stakeholder: School/ Borough)	. Reduce sources and exposure			. X				. X			. x		. x	
. 11	. Upgrade / Maintain Heating System Equipment	The boilers in the main school building date from the early 1990s, are inefficient and are working at overcapacity. These boilers should be upgraded. The pipework should be flushed and cleaned of gunge to allow fluids to flow more easily. This will allow more efficient heat transfer. Any air pockets in the system should be sought out and drainage should be undertaken to remove them. This should be a low-cost, quick-win option that will reduce gas use and hopefully also address the imbalance of hot and cold rooms throughout the school. Another way of addressing this issue would be to rearrange the pipework to have different zones of heating (to different levels). So, for instance, if the boiler comes on at 5am it heats the colder zones first to give them an extra hour. The existing pipework is probably not set up for this and it might be expensive re-arranging, but it might resolve the hot/cold issue.	. Reduce exposure to emissions		. X		Improved learning environments Reduced energy consumption and reduced operating costs		. X	. X	. X	. X	. X		. X	

Mos	sure	Description	Purpose		tial Air Qual vement	lity	Wider Benefits	Cost			Deliver	ability		Exped	cted Stakeh ort	older
IVICE	isui c	Description	i uipose	Low	Medium	High	Wider Deficits	Low	Medium	High	Quick Win	Medium Term	Long Term	Low	Medium	High
		As the radiators are old, they are more likely to have a low heat-transfer. These should be replaced if possible. At the least, thermostatic radiator valves should be installed on radiators that are too hot. Finally, the 'new block' plant room flue should be altered to emit at roof level.														
. 12	. Optimising Compensator Control System	Installation of an Optimising Compensator Control System to reduce time the boiler is used based on e.g. weather, occupancy of school etc.	. Reducing sources and exposure	. x			Reduced energy consumption and reduced operating costs	. X			. X					. X
. 13	. Improved insulation	In the main school building, install new insulation panels or spray on polyurethane foam between ceiling beams to improve energy efficiency, reduce heat loss, lessen energy usage, and potentially boiler runtimes. Potentially less heat gain in hot weather, reducing the need to open windows for ventilation.	. Reduce sources and exposure	. x			Reduced energy consumption and reduced operating costs Improved learning environments		. X	. X	. X				. X	
. 14	. Air Filtration Systems	Consider investing in air filtration systems in classrooms most exposed to poor air quality and reliant on natural ventilation. These systems are relatively high cost, only cover a single room per unit, and require ongoing maintenance and power consumption, but have demonstrated some encouraging initial scientific evidence of efficacy, with titanium dioxide proven to act as a reducer for NO _x and NO ₂ , and assist with virus reduction.	. Reduce exposure to emissions	. x			Improved learning environments Child health and welfare		. ×			. x			. x	
Beh	aviour Change	(Key Stakeholder: School/ Borough)														
. 15	. Engagement Activities	Deliver lesson plans with bespoke materials, poster and London school curriculum (see Appendix C), raising awareness of the issues and the type of measures that can have a positive impact on reducing poor air quality. This could count as a STARS 'Other Curriculum Activity'.	. Awareness raising and behavioural measures	. x			Awareness raising Secure community buy-in for measures Potential STARS measure	. X			. X				-	. X
. 16	. Behaviour Change . (Pupils/Famili es)	Prepare 'Welcome Packs' for new pupils / parents that includes the promotion of apps / sites such as 'www.walkit.com' to a) promote walking to / from school and b) promote the suitable walking routes to avoid air pollution	Behavioural measures / reducing exposure to emissions.	. x			Awareness raising Secure community buy-in for measures	. X			. X		-		. ×	

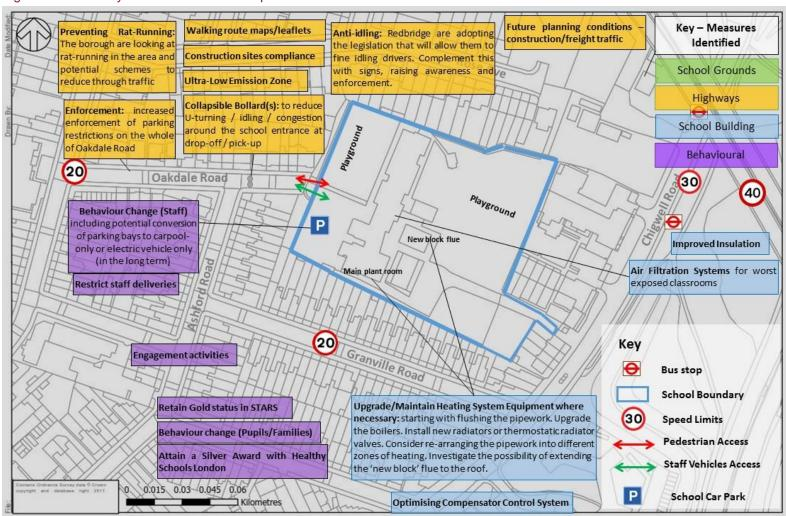
Mos	asure	Description	Purpose		tial Air Qua vement	lity	Wider Benefits	Cost			Deliver	ability		Exped	cted Stakeh ort	older
IVIE	suie	Description	ruipose	Low	Medium	High	Wider beliefits	Low	Medium	High	Quick Win	Medium Term	Long	Low	Medium	High
		hotspots (as described above). Another map could also be produced that sets out suitable places to park for park and striders. A leaflet could raise awareness about air quality (facts such as it being worse in cars). Some of these behaviour change measures could be tied in with the school's code of conduct.	. Promoting sustainable transport.				Could contribute towards STARS progress									
. 17	. Behaviour Change . (Staff)	Ensure staff are aware of the free cycle training available to them and incentivise active and sustainable transport for commuting, including car sharing schemes. In the long term, there is the possibility of converting parking bays in the school car park into dedicated spaces for car sharers or electric vehicles, to incentivise more sustainable transport. Some simple postcode analysis would help identify potential for car shares among staff.	. Behavioural measures / reducing exposure to emissions . Promoting sustainable transport	. x			Awareness raising Could contribute towards STARS progress	. X			. X		. X			. X
. 18	. Attain a Silver Award in Healthy Schools	This will entail reviewing the school's practices in promoting health & wellbeing that must be evidenced (via a Review Tool). Once a silver award is achieved, the school should go on to ultimately strive for a Gold Award.	Behavioural measures / reducing exposure to emissions.	. x			Awareness raising Supports STARS and HSL objectives	. ×			. X					. X
. 19	. Retain Gold status in STARS	Retain the school's gold status by continuing to promote active travel and reduced emissions, also signposting additional initiatives and avenues of support. Document and track progress, and continue to implement recommendations. As mentioned earlier in the table, the Walking Route Maps / Leaflets, Collapsible bollard, Construction sites compliance, Anti-idling and Engagement Activities measures could count towards STARS progress and help the school retain their gold award.	. Behavioural measures / reducing exposure to emissions.	. x			Awareness raising Supports STARS and HSL objectives	. X			. ×	. ×		•		. X
. 20	. Restrict staff deliveries	Deliveries made to people's workplace accounts for a significant percentage of total volume of traffic in London and therefore emissions. Restricting staff related deliveries to the school and promoting the use of 'Click	. Reduce sources of emissions	. x				. ×			. X			•	. X	

Me	asure	Description	Purpose		tial Air Qua vement	lity	Wider Benefits	Cost			Deliver	ability		Expe	cted Stakeh ort	nolder
IVIC	asure	Description	T urpose	Low	Medium	High	Wider Deficition	Low	Medium	High	Quick Win	Medium Term	Long Term	Low	Medium	High
		& Collect' can contribute towards enhancing air quality.														
Wic	ler Measures (K	ey Stakeholder: Borough/ TfL/ GLA/ Central Gov	vernment)													
. 21	. Targeted scrappage scheme for polluting vehicles entering London	Engage with any future proposals or consultations regarding the introduction of a targeted scrappage scheme, aimed at more polluting vehicles recorded entering London regularly over an extended period, promoting a transition to ultra-low emission vehicles, in conjunction with measures to promote more sustainable transport.	. Reduce sources and exposure			. X				. X			. X	. X	-	
. 22	. Reform Vehicle Excise Duty	Lobby national government to reform Vehicle Excise Duty to reflect emissions of local pollutants as well as CO ₂ , and remove the ongoing incentivisation this lends to diesel vehicles.	. Reduce sources and exposure			. x			. X				. X	. x		
. 23	. Promote a transition to electric heating and heat pumps	Seek to promote the principles of 'an all- electric city', including reducing/eliminating the use of gas in buildings, which city wide account for over 33% of emissions, by requiring or incentivising the use of electric heating/cooling via heat pumps in new buildings and major redevelopments.	. Reduce sources and exposure			. X			. ×				. x	. x		
. 24	. Reform Buildings Regulations to promote heat pumps	Support and promote dialogue at a national level concerning buildings regulations and how they're calculated to better account for local air quality issues as well as energy efficiency, and so promote wider deployment of technologies such as heat pumps.	. Reduce sources and exposure		. x				. X				. x	. x		
. 25	Zero emission zones	Review the effectiveness of planned measures and develop an approach for introducing a zero emission zone in central London and town centres in the short to medium term, and larger inner London and London-wide zones in the longer term. To be developed in conjunction with other policies such as the creation of Liveable Neighbourhoods, reducing road danger and making more efficient use of the street network, including for freight and servicing.	. Reduce sources and exposure			. X				. x			. X	. x		

M	easure	Description	Purpose		tial Air Qual vement	·	Wider Benefits	Cost			Deliver	ability		Exped Suppo	cted Stakeh ort	older
				Low	Medium	High		Low	Medium	High	Quick Win	Medium Term	Long Term	Low	Medium	High
	~	Any specific schemes would be subject to statutory consultation.														

5.2 KEY RECOMMENDATIONS

Figure 9 – Summary Recommendations Map



5.3 PRIORITISED MEASURES FOR THE SCHOOL

- 5.3.1. To help prioritise what measures should be progressed for the school, borough officers and representatives of the school were asked:
- 5.3.2. 'Based on the toolkit of measures and the findings of the observations and initial analysis, what are the top three measures you would prioritise for the school?'
- 5.3.3. Three of the more key measures were considered to be (in no particular order):

Collapsible Bollard(s) on Oakdale Road

- 5.3.4. Many parents, especially latecomers, drive down Oakdale Road to the end, where the school entrance is, drop-off their child and then perform a three-point turn. There are road safety issues associated with this, as there are lots of children walking in this area (the only pedestrian entrance is here).
- 5.3.5. Installing one or more collapsible bollards at the end of Oakdale Road, by the school entrance, would prevent drivers from doing three point turns outside the school entrance. This could be manually operated by a member of staff (there is always a member of staff outside the school at drop-off/pick-up time), therefore allowing staff or parents with pupils in wheelchairs to continue to be able to access the school car park.
- 5.3.6. Another option to investigate could be a one way system on Oakdale Road, which would encourage parents to use Ashford Road instead of turning around and driving back up Oakdale Road.

Heating and Ventilation Upgrades

- 5.3.7. The boilers at the school are very old, dating from the early 1990s. The pipework and radiators are also old. As such, the system is very inefficient. It takes a long time for the side of the building farthest from the plant room to heat and standalone heaters are sometimes used to heat cold rooms. The upstairs classrooms in the main building get hot sometimes and the windows are opened. Doors are often opened for ventilation. Another issue is the flue in the new block going out onto the playground.
- 5.3.8. Due to the age and the various problems described above, we recommend that a full upgrade/replacement programme for the heating system is implemented at the school. The main boilers should be replaced in both the main building and the new block. All radiators, pipework and insulation should



be reviewed and replaced if necessary. The pipework could be rearranged to have different zones of heating (to different levels). Finally, an optimising compensator control system should be installed and used.

Behaviour Change

5.3.9. There is more that could be done to reduce pupils' exposure to the polluted streets while walking to/from the school. Therefore, as a way of ensuring pupils take the least polluted routes available

when walking/scooting/cycling, we recommend that walking route maps are produced and distributed to families. Another map could also be produced that sets out suitable places to park for park and striders. A leaflet could raise awareness about air quality (facts such as it being worse in cars). Some of these behaviour change measures could be tied in with the school's code of conduct. Engaging families with these soft measures when families first join the school, as part of a 'Welcome Pack' that also promotes apps / sites such as 'www.walkit.com', is the most likely way to ensure the message gets through and the good behaviour continues in the long term.

5.3.10. Staff could be made aware of the free cycle training available to them and active and sustainable transport for commuting, including car sharing schemes could be incentivised. In the long term, there is the possibility of converting parking bays in the school car park into dedicated spaces for car sharers or electric vehicles, to incentivise more sustainable transport. Some simple postcode analysis would help identify potential for car shares among staff.

5.4 STARS ACCREDITATION SCHEME FOR SCHOOLS

5.4.1. STARS is TfL's world leading school travel accreditation scheme, inspiring young Londoners to travel smarter and more sustainably, and should form the framework within which the behaviour change related components of the above recommendations are recorded.



- 5.4.2. Many of the recommendations would also serve to contribute towards the required 'travel activities' and 'support activities' required to attain Gold status which should ultimately be the aim for the school.
- 5.4.3. Equally by embracing the STARS process, delivering sustainable travel activities, achieving modal shift targets and demonstrating effective community engagement, the school will have successfully delivered air quality improvements through reduced travel by cars. The framework of STARS enables the school and borough to document, track and share their continued progress, and embed and implement the recommendations throughout the school community.
- 5.4.4. Schools are encouraged to note any air quality related activity undertaken on their TfL STARS profile stars.tfl.gov.uk, and to help inspire other schools, they are required to tell their story for each activity they have delivered.
- 5.4.5. Table 3 outlines the requirements for achieving the Bronze, Silver and Gold accreditation. Oakdale Junior School is a gold-accredited school.

Table 3 – STARS Scheme Accreditation Requirements

Bronze	Silver	Gold
 Complete 10 different 'travel activities' from the list of 80. Evidence is not required but it is recommended. Complete 6 different 'supporting activities' from the list of 40. Evidence is not required but it is recommended. Complete a hands up survey (with a respondent rate of at least 90%) to get a baseline understanding of how pupils get to school Set targets for a minimum of two modes 	 Complete 20 different 'travel activities' from the list of 80. Evidence is required and must be submitted to the STARS website. Complete 10 different 'supporting activities' from the list of 40. Evidence is required and must be submitted to the STARS website. Demonstrate that a shift away from the car has been achieved through hands up survey results Record its staff travel patterns, through the same hands up survey method Set up a School Travel Plan working group with student representatives Present various bits of evidence of pupil, governor, staff and school council involvement (such as meeting minutes) Conduct consultation with parents and show results of this Carry out research and/or consultation 	 Complete 25 different 'travel activities' from the list of 80. Evidence is required and must be submitted to the STARS website. Complete 15 different 'supporting activities' from the list of 40. Evidence is required and must be submitted to the STARS website. Demonstrate that mode share has been shifted away from the car by at least 6%, or that 90% of travel is done by non-car modes Demonstrate that the targets from the last academic year were achieved or exceeded Demonstrate that residents and neighbours are aware of the school's plans to promote safer and more active travel Demonstrate that the travel plan is an agenda item on at least one senior management meeting per year Demonstrate that safe and active travel is part of the School Development Plan

5.4.6. Our recommended measures for the school include a number of initiatives that would also count towards the Junior School maintaining their Gold STARS scheme accreditation, including: 'anti-idling awareness raising measures', 'construction sites compliance' and 'collapsible bollard(s) on Oakdale Road'. STARS activity cards are available for these measures, as well as wide range of other topics https://stars.tfl.gov.uk/Explore/Idea.

5.5 HEALTHY SCHOOLS LONDON

- 5.5.1. The Healthy Schools London programme should also as framework for promoting sustainable transport measure that will contribute towards improved local air quality. To achieve the Healthy Schools London Bronze award, one of the criteria is that "the school promotes active travel to and from school", and provides a number of examples, including:
 - By implementing a school travel plan and running active travel initiatives such as:
 - walk/cycle to school days

- walkers/cyclers breakfast clubs
- cycling at break times
- pedestrian skills and cycle training
- active travel competitions
- accreditation programmes
- 5.5.2. The schools must complete the following statements:
 - Active Travel is promoted by:
 - School travel plan: Date awarded/reviewed
 - Active travel initiatives including:
- 5.5.3. Our recommended measures for the school include a number or initiatives that would also count towards these criteria, including a variety of proposals to promote improved environments for walking, scooting and cycling, and initiatives to promote behaviour change and raise awareness of benefits of active travel.

5.6 AIR QUALITY ALERTS

- 5.6.1. When high and very high air pollution is forecast, air quality alerts are displayed at many public locations across London including 2,500 bus stop countdown signs and all Tube stations. Alerts and guidance are also available via social media, an app and a text alert service providing information and guidance on the alert level.
- 5.6.2. The Mayor has recently (January 2018) expanded his existing air quality alerts systems and appointed King's College London to continuously monitor air pollution using the existing air quality monitoring network and cutting-edge modelling tools, delivering alerts as required. They will also directly notify a wider group of stakeholders so that the alerts are disseminated more widely and targeted at Londoners who are most vulnerable to the impacts of poor air, including schools.
- 5.6.3. Each school has been provided with further information via email on what the alert means, and how to reduce pupils' personal exposure, and they can contact AirQualityLondon@london.gov.uk for more information.

5.7 ENGAGEMENT

5.7.1. Engagement activities to raise awareness of the issue of air quality amongst children and the school community are fundamental to achieving change.



MAYOR'S LONDON CURRICULUM PROGRAMME

- 5.7.2. The London Curriculum offers a wide range of high-quality teaching resources supporting most subjects on the national curriculum, CPD for teachers and events for children. Resources and activities are inspired by the city's diverse culture, heritage, science and technology, built environment, green spaces and rivers.
- 5.7.3. The Mayor of London's Air Quality Audits will be supported by a new programme of targeted activity delivered through the London Curriculum. The focus of the programme is to support teacher subject knowledge, and confidence to tackle air quality as a science subject recognising that this requires a wide knowledge and skill base of science, statistics and mapping. Activities associated with the above is detailed in Appendix C, for delivery by the schools / London Curriculum during the spring and summer terms, and summarised below:

AUTUMN TERM

- WSP undertake school AQ audits
- London Curriculum engage with schools / school champion.
- By mid-October publish forward dates for spring term activity.
- Publish London.gov. web page which brings together the offer.

SPRING TERM - TEACHER FOCUSED ACTIVITY

- STEM Learning package of available cpd on air quality
- RGS primary school geography network meeting

- ESRI training on mapping software for schools
- GLA provides schools with results and recommendations from WSP's audits, including outputs to be used for lesson material to use in future projects / initiatives.

SUMMER TERM - PUPIL FOCUSED ACTIVITY

- Schools undertake project with pupils.
- National Clean Air Day June 2018.
- Support from IRIS/Science Learning Partnership/STEM Ambassador TBC.
- Schools recognition of air quality projects/celebration TBC.

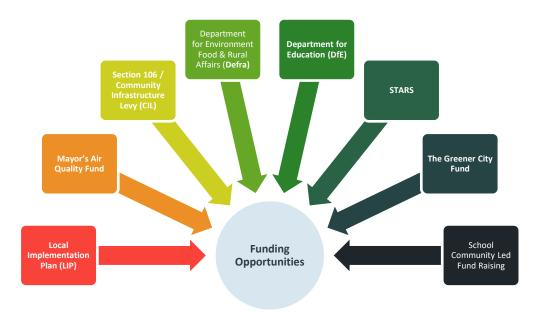
HEALTHY EARLY YEARS LONDON (HEYL)

- 5.7.4. Building on the success of Healthy Schools London, Healthy Early Years London is an awards scheme funded by the Mayor of London that supports and recognises early years setting achievements in child health, wellbeing and school readiness. Healthy Early Years London focuses on the whole child and gives settings a framework for their activity with children, parents, carers and staff and the wider community. HEYL will help to reduce health inequalities by creating environments which support a healthy start to life and promote a whole setting and targeted approach across a number of themes including Sustainability-active travel and air quality.
- 5.7.5. HEYL complements and enhances the statutory Early Years Foundation Stage (EYFS) framework, providing further focus on children, families and staff health and wellbeing. There are 4 levels of Awards: HEYL First Steps, Bronze, Silver and Gold. HEYL can be used as an improvement tool to support practice in all Early Years settings including active travel:
 - Active travel is supported and encouraged, both for journeys to and from the setting and for trips (e.g. walking, scooting)
 - The setting is signed up to receive air quality alerts from www.airtext.info/alerts
 - There are activities and information available for parents and carers to support sustainability including: active travel, recycling or energy saving
 - Practitioners are able to discuss and advise parents and carers on active travel
- 5.7.6. The full programme is due for official launch in spring 2018 which is intended to reach all 13,000+ settings and providers of childcare across London.

5.8 FUNDING OPPORTUNITIES

5.8.1. A wide range of potential funding sources are available and should be considered to progress some of the measures outlined above, as set out in the figure below.

Figure 10 – Summary of funding opportunities



5.8.2. Below, we discuss each of these in turn and set out the criteria associated with obtaining these funding opportunities, to enable the borough / schools to understand what measures they could progress with the funding opportunities that exists.

Local Implementation Plan (LIP)

- 5.8.3. A primary source of funding is linked to the Local Implementation Plan (LIP) 3 that will provide spending from April 2019 until April 2020, with bidding closing in October 2018. The guidance on bidding specifically references the need to improve air quality at schools:
 - '2.34 In the short- to medium-term, there must be a particular focus on action to reduce air, pollution, reducing exposure to it and tackling pollution hotspots, which boroughs should support through their LIP. Locations that have large numbers of vulnerable Londoners, such as schools, should be prioritised for action. In particular, the boroughs have an important role in ensuring recommendations from the Mayor's school air quality audit programme are implemented, and LIP funding can be directed at both the audits and the delivery of measures.'
- 5.8.4. It is expected that recommendations from the audits can be implemented by the London boroughs using funding from TfL's Local Implementation Plan (LIP) funding stream, but this is subject to boroughs prioritising this area. It is ultimately at the discretion of the borough to follow this guidance and allocate money to fund the measures outlined above.
- 5.8.5. Whilst the Mayor has allocated funding for the first 50 audits, he expects the London boroughs to roll this out so that every school that is located in an area of high pollution can benefit from this

approach. LIP funds are a source of funding for this, and guidance is being developed, alongside an audit toolkit and template, to be used locally to complete school air quality audits for other schools.

Mayor's Air Quality Fund (MAQF)

- 5.8.6. The MAQF is a £20 million fund, over ten years to support new projects by London boroughs to improve air quality. The first round of funding supported a wide range of projects, including: freight consolidation, green walls, low emission vehicles, reducing pollution from construction sites and digital signage to reduce engine idling.
- 5.8.7. In summer 2018, the third round of MAQF funding will open for applications (for projects commencing in April 2019).

Section 106 / Community Infrastructure Levy (CIL)

- 5.8.8. Section 106 (S106) agreements and Community Infrastructure Levy (CIL) are potential sources of funding towards measures to address local air pollution.
- 5.8.9. S106 agreements, also known as planning obligations, are legal agreements made between local authorities and developers, and designed to address issues that new developments may cause or worsen on local infrastructure. The content of a S106 agreement is agreed during the consultation period of the planning application and the agreement is prepared by the council's solicitor.
- 5.8.10. A Community Infrastructure Levy (CIL) is a planning charge introduced by the government via the Planning Act 2008. It provides a means of ensuring that a new development contributes to the cost of the infrastructure that the development will rely on, such as schools and roads.
- 5.8.11. The levy applies to most new buildings and charges are based on the size and type of the floor space being created. The idea behind the CIL is that it's fairer, faster and more certain than the system of S106 planning obligations, which are negotiated on a case-by-case basis and that contributions can be sought in accordance with local policy objectives.

Liveable Neighbourhoods

5.8.12. A Liveable Neighbourhood scheme will deliver attractive, healthy and safe neighbourhoods for people and involves changes to improve conditions for walking and cycling and reducing traffic dominance – all of which can play a part in reducing air pollution. The types of measures that can be funded via this programme may include new pedestrian crossings, a network of good cycle routes, redesigned junctions, restrictions on motor traffic in town centres as well as wider improvements against each of the ten Healthy Streets Indicators.



5.8.13. The programme has a budget totalling £85.9m over the five financial years (2017/18 – 2021/22), excluding the funding for the remaining Major Schemes that will be completed during this period. Although costs will vary considerably from scheme to scheme, it is expected that TfL contributions for most schemes will fall within a range of £1m to £10m, with the majority probably under £5m.

Department for Environment Food & Rural Affairs (Defra) Air Quality Grant Scheme

- 5.8.14. Defra's air quality grant scheme provides funding to eligible local authorities to help improve air quality. The scheme helps local authorities to make air quality improvements and to meet their statutory duties under the Environment Act 1995. It has awarded over £52 million in funding to a variety of projects since it started in 1997.
- 5.8.15. It is noted that the applications for 2017 to 2018 has now passed (December 2017) but it is recommended that Local Authorities submit future applications to implement some of the measures outlined within this report. It is noted that LA's have previously successful applied for funding some behavioural / awareness raising measures. For example, the London borough of Islington was awarded £50,000 as part of a school focussed awareness and engagement campaign.

Department for Education (DfE)

- 5.8.16. There may be scope for delivering some of the measures identified through DfE funding for school buildings and land, including capital funding for schools and academies, such as the Condition Improvement Fund, Priority School Building Programme, Early Years Capital Fund.
- 5.8.17. Additionally, the Salix Energy Efficiency Loan Scheme provides funding for schools and colleges through DfE, to reduce energy costs through the installation of energy efficiency technologies. This funding would apply to measures designed to reduce



emissions through improving building energy use – such as replacing an older boiler with a heat pump, or increasing building insulation. To receive funding a project would need to save energy as well as improve air quality, and energy savings would need to have a payback period of eight years or less. In addition, the project must not exceed a maximum cost of £200 per tonne of CO₂ saved.

Greener City Fund

- 5.8.18. The Mayor's Greener City Fund (www.london.gov.uk/greenercity) includes a range of programmes to create and improve green spaces and encourage tree planting in London. This is part of the Mayor's commitment to making a London a National Park City.
- 5.8.19. Two grant schemes, offering grants between £5,000 and £50,000 are open to applications from schools:
 - Community Tree Planting Grants will support applicants to plant trees and help improve children's access to nature. This includes supporting tree planting in areas where there are currently low levels of tree cover, or where trees could help tackle issues such as air pollution. The next funding round will open in spring 2018 for projects to take place in the winter 2018/19.
 - Community Green Space Grants aim to improve and increase green space across London, and can include greening playgrounds or routes to school, or natural play space for children. The next funding round will open in summer 2018 for projects to take place in 2019.

RE:FIT

- 5.8.20. RE:FIT London is jointly funded by the GLA and the European Union European Regional Development Fund, and is helping to achieve the Mayor's aim for London to be a zero carbon city by 2050. The programme is designed to help public sector organisations save carbon, energy and money by retrofitting buildings to make them more energy efficient, from simple measures like lighting and controls to solar panels. Since it was established in 2009 the programme has not only reduced carbon emissions, but also resulted in large guaranteed energy savings (typically around 15-25%).
- 5.8.21. The RE:FIT London Programme Delivery Unit is an expert team which provides free end to end support to deliver projects.
- 5.8.22. The RE:FIT framework of energy service companies saves time and resources for organisations that are procuring retrofit services and works and because it is an energy performance contracting framework guarantees energy and cost savings. Schools in particular benefit from being able to procure through this framework via a fast-track route. Further information is available at www.london.gov.uk/refit

TfL STARS Reward Scheme

- 5.8.23. Whilst there is no specific funding attached to STARS, as gaining STARS accreditation helps boroughs to achieve their targets for reducing school related car travel, and increasing cycling and walking, they often choose to link it to incentives such as local grant funding through their LIP programmes and priority access to other opportunities.
- 5.8.24. It is important for boroughs to highlight that a possible benefit of getting STARS Accreditation is that it will potentially enable them to access funding for a variety of measures that contribute towards improving air quality and health. In broad terms, funding can be secured if the proposed measure:

- Promotes one aspect of safer and smarter travel choices (walking, cycling, scooting, safer / smarter driving, public transport and road safety).
- Helps the school reduce congestion (and pollution) in the vicinity of the school.
- 5.8.25. Ideas include, but are not limited to:
 - Training pedestrian skills, scooter safety, balance bike, cycling
 - Cycling storage, helmets, pool bikes, bike market, Dr Bike
 - Resources sustainable travel and road safety books, reflective and fluorescent products
- 5.8.26. It is increasingly important that boroughs seek to create a portfolio of funding opportunities, and with that in mind other potential funding sources include:
 - Local Clinical Commissioning Groups (CCG) https://www.nhscc.org/ccgs/
 - Health and Wellbeing Boards:
 https://www.gov.uk/government/uploads/system/uploads/attachment_data/file/215261/dh_13173

 3.pdf
 - Charitable Trusts
 - Local business funding
 - Consortium approach pooling funding with other boroughs and achieve economies of scale

Other Funding Sources

- 5.8.27. There are several grant funding bodies who may be interested in funding recommendations particularly if a borough links up with a community organisation https://www.dsc.org.uk/category/fundraising/funding-sources/
- 5.8.28. Boroughs could also seek to influence the Joint Strategic Needs Assessment process undertaken by Health and Well Being Boards and Directors of Public Health. This is the process which looks at local clinical, health and well -being population needs, and on which CCGs base their funding priorities.

Other sources of funding for green infrastructure

- 5.8.29. Potential sources of funding for green infrastructure in schools include:
 - The Tree Council's **Trees for Schools** programme offers grants between £100 and £700 to fund tree planting www.treecouncil.org.uk/grants/trees-for-schools
 - The Woodland Trust offers free trees for schools <u>www.woodlandtrust.org.uk/get-involved/schools/trees-for-schools/</u>
 - The **Gregg's Foundation Environmental Grants** offer up to £2,000 for projects that improve the physical environment in a way that will improve people's lives, including in schools where the project is accessible to the wider community www.greggsfoundation.org.uk/environmental-grant
 - **Tesco Bags of Help** offer up to £4,000 to a wide range of projects, including environmental improvements to school grounds www.groundwork.org.uk/Sites/tescocommunityscheme
 - The Big Lottery Fund's Awards for All programme offers up to £10,000 for a wide range of projects that "improve the places and spaces that matter to communities", including schools www.biglotteryfund.org.uk
 - Learning Through Landscapes Nature Grants Scheme –grants will re-open in Spring 2018 www.ltl.org.uk/naturegrants
 - Trees for Cities are a charity able to match-fund the remaining shortfall after the financial contribution towards the project from the land owner. Their most notable schools programme is

- the Edible Playgrounds programme, which includes the design and creation of an edible teaching garden space within school grounds. Their other programmes include School Greening projects (mini forest style spaces, wildlife areas, biodiversity features) and Trees for Schools, a programme funded by Defra and delivered in partnership with the Woodland Trust. https://treesforcities.org/projects/schools/
- Groundwork London are an environmental regeneration charity specialising in community-based green interventions and behaviour change, with a team of Landscape Architects and community officers who can support schools in designing and implementing green interventions, supporting the curriculum and taking a 'whole school' approach to understanding air quality. They also manage programmes that could offer funding for schools in considering their interventions, and fundraising support. Contact londonairquality@groundwork.org.uk, www.groundwork.org.uk/london

School Community Led Fund Raising Initiatives

5.8.30. As well as the specific funding opportunities outlined above, there is an important role for the School, Ward Councillors, the Parent's Teachers Association (PTA) and School Governors, both in a lobbying and leadership capacity, and as vehicles for fundraising to support and promote particular measures and initiatives.

5.9 MONITORING

- 5.9.1. An important outcome of the school air quality audits will be in assessing the effectiveness of different schemes and initiatives implemented, so that the findings can be used to continually update and refine the toolkit of measures for use in future audits.
- 5.9.2. Whilst it will likely prove difficult to disaggregate the impact of a range of measures when implemented simultaneously, by recording this information across all participating schools in London, and pooling the findings, it will provide some useful overall insights into what types of solutions work best in practicche amongst a given set of conditions.
- 5.9.3. In order to undertake these assessments and build on the existing evidence available, it will be essential to establish an effective baseline dataset, and plan a programme of monitoring post implementation of any measures. This monitoring may include a wide range of metrics including surveys, traffic information, and air quality monitoring. The scope for monitoring should be proportionate to the extent of the problem and the scale of the investment.
- 5.9.4. Where possible such monitoring should cover:
 - Key pollutants (NO_x, PM₁₀, PM_{2.5}), and/or
 - a range of other suitable metrics (i.e. travel to school mode shares, STARS and Healthy Schools accreditations, traffic counts (as a proxy for road transport emissions), school buildings and boiler conditions, surveys and behavioural responses of parents/staff).
- 5.9.5. The Mayor recently announced the trial of new air quality monitoring sensors in hundreds of hot spots across London, including schools, as well as fleet of mobile sensors, which if successful may be used to monitor localised air quality around the school, in addition to the network of existing monitors when already located near the school.
- 5.9.6. The GLA will be seeking to maintain the dialogue with boroughs, and to facilitate the sharing of findings and experiences as different measures and initiatives are implemented following the audits.

This will enable an assessment of their effectiveness in reducing sources of, or exposure to, local air pollution. It is envisaged this will take place 6-12 months after the audit programme is concluded.

Chapter 6 – Next Steps

6 NEXT STEPS

- 6.1.1. Based on our experiences in undertaking the audit, we found there to be a passionate group of individuals representing both the school and the borough council, who were eager to make a difference, and enthusiastic about delivering a range of solutions to improve local air quality for the children, and the wider community as a whole.
- 6.1.2. The borough and key stakeholders should investigate the scope for rapidly delivering key measures from the recommendations, in order achieve a combination of quick win improvements for the school, but also thinking more holistically about how some of the medium to longer term recommendations can be progressed, to deliver transformational change, to the lasting benefit of future generations.'
- 6.1.3. By participating in this audit the following steps have been completed:
 - Identified the sources of outdoor air quality and potential exposure by primary school children.
 - Engaged school communities, including in a review of their TfL STARS travel plan, educating stakeholders about the impacts of air pollution and providing recommendations on activities, initiatives and policies that the primary school could implement to further reduce emissions and/or exposure.
 - Engaged with the borough to inform the feasibility of the proposed recommendations.
 - Recommendations for the boroughs consideration and future implementation.
- 6.1.4. In order to take forwards the recommendations identified within this report, the borough council will need to continue to work closely with the school and local community, building on the relationships already in place.
- 6.1.5. A wide range of potential funding sources are identified within the report, and borough councils and schools are encouraged to apply for these where appropriate to maximise the potential for delivering the recommendations.
- 6.1.6. The School and wider school community, including School Governors, have an important leadership role in ensuring that measures to reduce exposure and emissions are included in the school's strategic plan.
- 6.1.7. STARS is an ongoing process, and the school should continue working towards the targets they have set, and continue adding to their air quality related activities, and uploading evidence to contribute towards achieving and sustaining higher levels of accreditation.
- 6.1.8. An important outcome from this project will be to build on our knowledge of how effective different measures prove to be over time, so that the findings can be used to continually update and refine the toolkit of measures for use in future audits.
- 6.1.9. We also hope that the borough and school will come together as part of a wider School Air Quality forum, to share their experiences with other boroughs and schools facing similar challenges.

- 6.1.10. A wide range of guidance and useful literature is available to support further studies, schemes or initiatives with the aim of improving local air quality:
 - GLA Local Authorities and Air Quality A summary of action taken by London boroughs to improve air quality
 - https://www.london.gov.uk/sites/default/files/borough_air_quality_report_2017_final_2.pdf
 - GLA Updated Analysis of Air Pollution Exposure in London
 https://www.london.gov.uk/sites/default/files/aether_updated_london_air_pollution_exposure_fin_al_20-2-17.pdf
 - British Lung Foundation Air Pollution Guidance for School Staff (https://neu.org.uk/system/files_force/publication-files/NEU%20BHF%20air%20pollution%20guidance%20FINAL.PDF?download=1
 - **DfE** Guidelines on ventilation, thermal comfort, and indoor air quality in schools
 - Better Places for People (World Green Building Council) Indoor Air Quality at Schools

Appendix A – The Mayor's commitment to improving air quality: Key Documents

The Mayor's commitment to improving air quality: Key Documents

The Mayor is implementing a significant programme of measures to reduce London's deadly air pollution and protect the health and wellbeing of all Londoners, enshrined within the following key documents:

- The London Environment Strategy a bold and ambitious strategy, with a particular focus on air quality. This is the first strategy to bring together approaches to every aspect of London's environment, including: air quality, green infrastructure, climate change mitigation and energy, waste, adapting to climate change and ambient noise.

 https://www.london.gov.uk/sites/default/files/london_environment_strategy___draft_for_public_consultation.pdf
- The Draft London Plan published in November 2017, places a considerable emphasis on air quality, with policy S|1 stating that London's air quality should be significantly improved, and exposure to poor air quality, especially for vulnerable people, should be reduced. https://www.london.gov.uk/what-we-do/planning/london-plan
- The Mayor's Transport Strategy 2018 The Mayor has set out ambitious plans to improve transport in London over the next 25 years in his draft Transport Strategy. It includes record investment in new and improved rail, tube and bus services, an unprecedented focus on walking and cycling, and a commitment to make the entire transport system zero-emission by 2050. https://www.london.gov.uk/sites/default/files/mayors-transport-strategy-2018.pdf
- Expanding the Ultra Low Emission Zone (ULEZ) and tightening the Low Emission Zone (LEZ) https://consultations.tfl.gov.uk/environment/air-quality-consultation-phase-3b/user_uploads/suporting-information-document-updated-12.12.17.pdf

A wide range of further information, guidance, funding and useful literature is available to support further studies, schemes or initiatives with the aim of improving local air quality, including, but not limited to:

- Local Authorities and Air Quality A summary by the GLA of action taken by London boroughs to improve air quality https://www.london.gov.uk/sites/default/files/borough_air_quality_report_2017_final_2.pdf
- Updated Analysis of Air Pollution Exposure in London GLA https://www.london.gov.uk/sites/default/files/aether_updated_london_air_pollution_exposure_final_20-2-17.pdf
- British Lung Foundation Air Pollution Guidance for School Staff (https://neu.org.uk/system/files_force/publication-files/NEU%20BHF%20air%20pollution%20guidance%20FINAL.PDF?download=1
- Guidelines on ventilation, thermal comfort, and indoor air quality in schools DfE https://www.gov.uk/government/consultations/ventilation-thermal-comfort-and-indoor-air-quality-in-schools
- Better Places for People (World Green Building Council) Indoor Air Quality at Schools http://www.worldgbc.org/sites/default/files/Better%20Places%20for%20People%20-%20Schools%20Briefing%20Notes%20-IAQ.pdf
- Air quality alerts Each school has been provided with further information via email on what the alert means, and how to reduce pupils' personal exposure AirQualityLondon@london.gov.uk
- Control of Dust and Emissions during Construction and Demolition SPG prepared by the GLA, which includes requirements for construction sites to monitor air quality and share the results with the borough https://www.london.gov.uk/what-we-do/planning/implementing-london-plan/supplementary-planning-guidance/control-dust-and
- The Mayor's Greener City Fund <u>www.london.gov.uk/greenercity</u>
- RE:FIT London jointly funded by the GLA and the European Union European Regional Development Fund, and helping to achieve the Mayor's aim for London to be a zero carbon city by 2050 as part of the Mayor's £34m Energy for Londoners programme. The programme is designed to help public sector organisations save carbon, energy and money by retrofitting buildings to make them more energy efficient. The RE:FIT framework of energy service companies saves time and resources procuring retrofit services and works. Schools in particular benefit from being able to procure through this framework via a fast-track route. Further information is available at www.london.gov.uk/refit

MAYOR OF LONDON

Appendix B – Audit Template

SCHOOL AIR QUALITY AUDIT TEMPLATE

School Name:

Address:

Key Telephone Contact:

Key Email Contact:

Head Teacher:

School Staff (name/role):

School Staff (name/role):

School Staff (name/role):

Borough Name:

Sub-region:

Borough AQ Officer:

Borough TP Officer:

Borough School Transport Officer:

WSP Auditor/s:



Audit Date:

Audit Time:

Weather Conditions:

Any exceptional circumstances:

Notable Events/ Traffic incidents:

Background Information

- 1. Pupil Numbers:
- 2. Building Description
- 3. School Building Age
 - a. Any extensions (building age)
 - b. Any planned growth?
 - c. BREEAM rating (if available)
- 4. Mode share and trip numbers, recent trends
 - a. Walk
 - b. Cycle
 - c. Public Transport
 - d. Car
 - e. Other

- 6. Local Area Type
 - a. City Centre
- b. Major Centre
- c. Metropolitan Centre

- d. Suburban
- e. Residential
- 7. Road Type
- a. TLRN Road
- b. Main Road
- c. Near Main Road
- d. Residential Street
- e. Cul-de-sac
- 9. Proximity to Road

Distance to largest adjacent road (m):

8. Street Type (Movement/Place)



10. Context Notes from School/Borough:

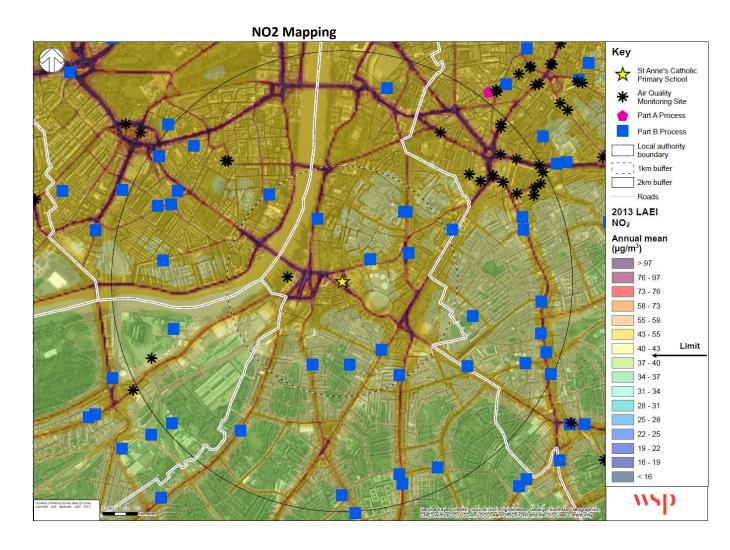
5. STARS status:



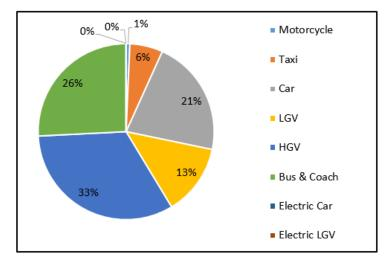




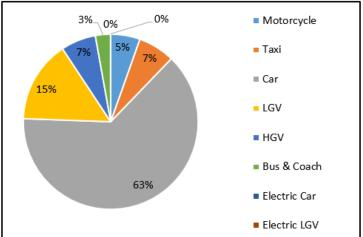
AIR QUALITY MODELLING RESULTS



Road Transport Emissions – Split by Source Sector



Road Transport Volumes (Split by Type)



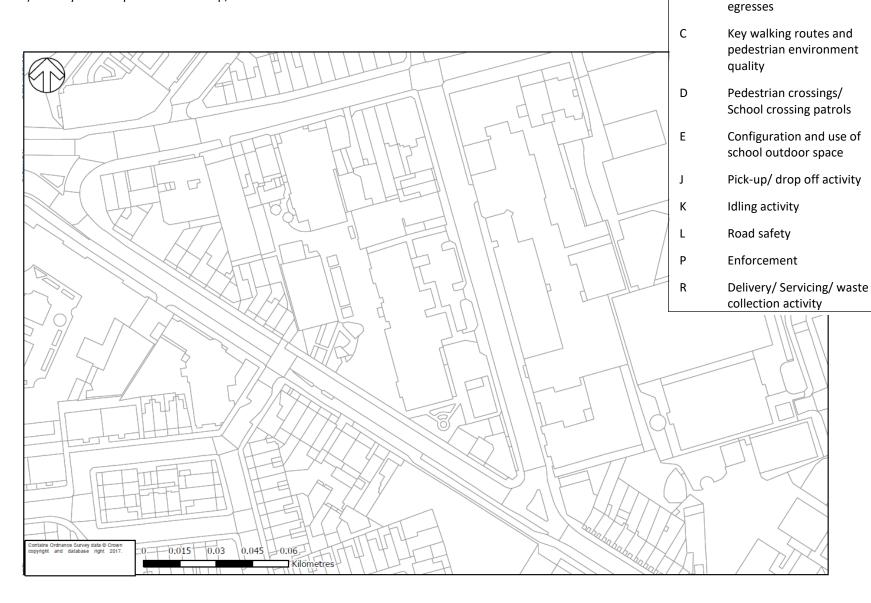






SCHOOL GROUNDS AUDIT CHECKLIST

- 1) Work through checklist Label each observation/issue with applicable letter (A, B, C)
- 2) Add number prefix if multiple (A1, A2)
- 3) Verify context plan i.e. bus stop, tube station locations



School Grounds Checklist

Vehicle access & egresses T

Pedestrian access &

Α

В

School Visitor parking

School Staff parking

School Vehicles (i.e.

Cycling environment

Minibus)

quality

barriers

site energy generating plant

sources

Other Parking

Extent of Trees/

Emissions from on-

Localised industrial

Construction activity

Street canyons

Shrubs/ Green

S

U

٧

Υ

Z

SCHOOL GROUNDS OBSERVATION NOTES	Source (i.e. factors influencing output of harmful emissions)	Exposure (i.e. factors influencing movement of children through an area, or waiting in an area)	Feedback Notes (i.e. from consultations, during observations/brainstorming session)

SCHOOL APPROACHES AUDIT CHECKLIST

- 1) Work through checklist Label each observation/issue with applicable letter (A, B, C)
- 2) Add number prefix if multiple (A1, A2)
- 3) Verify context plan i.e. bus stop, tube station locations



- **School Approaches Checklist** С Key walking routes and pedestrian environment quality Pedestrian crossings/ School crossing D patrols Other pedestrian waiting spaces F G Traffic volumes, flow and composition Н Congested junctions Road widths, speed limit and traffic calming measures Pick-up/ drop off activity J Κ Idling activity L Road safety Μ Road access restrictions Ν School Keep Clear hatching 0 Waiting and Loading restrictions Р Enforcement Q Bus stops/ Coach stops Delivery/ Servicing/ waste collection activity R S School Visitor parking Т School Staff parking School Vehicles (i.e. Minibus) U ٧ Other Parking W On-street parking restrictions Χ Key nearby attractors/ traffic generators Υ Cycling environment quality Extent of Trees/ Shrubs/ Green barriers Ζ Emissions from off-site energy generating plant Localised industrial sources
 - Construction activity
 - # Street canyons

SCHOOL APPROACHES OBSERVATION NOTES	Source (i.e. factors influencing output of harmful emissions)	Exposure (i.e. factors influencing movement of children through an area, or waiting in an area)	Feedback Notes (i.e. from consultations, during observations/brainstorming session)

EXTERNAL CHECKLIST FACTORS – GUIDANCE FOR AUDITORS

Ch	ecklist Factors	Description	School Grounds	School Approaches
Α	Vehicle access & egresses	Level of activity (indic % of total movements)	Х	
В	Pedestrian access & egresses	Level of activity (indic % of total movements)	Х	
С	Key walking routes and pedestrian environment quality	Pedestrian Desire lines catered for? Footway widths (distance of peds from carriageway). Barriers/ obstacles to walking? Lighting? Public realm quality? Pedestrians from all walks of life? Shade and shelter? Places to stop and rest? Not too noisy? People feel safe? Things to see and do? People feel relaxed?	х	х
D	Pedestrian crossings/ School crossing patrols	Proximity to emissions sources? Safety. Convenience. Routed over crossing in proximity to traffic emissions? Wait time? Maintenance condition? Personal safety? Accessibility?	х	x
E	Configuration and use of school outdoor space	Playgrounds, outdoor spaces. Proximity to emissions sources, particularly where children are exposed for longer durations. Where do children spend time outside, during breaks, PE, queuing, off-site? Differ by age groups?	Х	
F	Other pedestrian waiting spaces	i.e. outside the school gates, other areas children/parents wait		Х
G	Traffic volumes, flow and composition	HGVs? LGVs? Taxis? ULEVs? Nature of flow – speed, stop-start?		х
Н	Congested junctions	Congested - resulting in queuing vehicles, stop-start traffic and additional emissions?		х
ı	Road widths, speed limit and traffic calming measures	Conducive to speeding, long crossing distances? Hostile/ unsafe?		х
J	Pick-up/ drop off activity	Drop off location/ activity	х	х
Κ	Idling activity	Where do vehicles idle, type, approx age, time, duration	Х	х
L	Road safety	Illegal or undesirable manoeuvring, pedestrian accident data	Х	х
M	Road access restrictions	Pedestrian Zones? No Motor Vehicles? Time based access restrictions?		х
Ν	School Keep Clear hatching	Where? Observed/ enforced?		X
0	Waiting /Loading restrictions	Single, double yellow lines? Kerb blips? Signage		х
Р	Enforcement	How well are restrictions obeyed/ enforced?		Х
Q	Bus stops/ Coach stops	Where do vehicles stop, type, approx age, time, duration? Which are used by children, where do children wait?		х
R	Delivery/ Servicing/ waste collection activity	Delivery to school or other site? Vehicle types, routing, timings, goods, locations	X	х
S	School Visitor parking	Where, how many, vehicle mix, active during visit	Х	х
Т	School Staff parking	Where, how many, vehicle mix, active during visit	Х	x
U	School Vehicles (i.e. Minibus)	Where, how many, vehicle mix, active during visit	Х	Х
٧	Other Parking	Nearby Resident/ P+D/ Business. Parking On-street/ off-street? Utilisation? Activity?	X	x
W	On-street parking restrictions	Resident Permit holder only? Business Permit holder? P+D? Unrestricted?		х
х	Key nearby attractors/ traffic generators	i.e. employment, supermarkets, shops, stations		х
Υ	Cycling environment quality	Cycle parking? Evidence of demand? Cycle friendly/hostile? Cycle routes?	Х	х
Z	Extent of Trees/ Shrubs/ Green barriers	Presence of planting and screening from roads	х	х
*	Emissions from on-site/ off-site energy generating plant	Gas-fired boilers and CHP Units	х	х
+	Localised industrial sources	Look out for additional part B sources not mapped – i.e. Dry cleaners, takeaway's etc. Car garages – painting cars	х	Х
!	Construction activity	Are there any construction sites? Construction traffic routing? Visible dust? Visible dust suppression/monitoring in place?	х	х
#	Street canyons	Where building height on both sides of the road is greater than road width	Х	х







SCHOOL BUILDING AUDIT CHECKLIST



Mark on plant room (i.e. Boiler Room).

Internal Layout	
Layout of building – class rooms and other rooms and exposure to emissions sources	Mark onto map – classrooms/assembly hall/staff room i.e. you could have store rooms or staff offices nearer the roads rather than classrooms. Class room windows fronting
	onto main road?

Heating	
Heat source type	e.g. gas boiler, heat pump, biomass boiler (wood fired, pellet fired, bio-diesel). Back up diesel generator?
Number	e.g. 3
Heating only or heating & hot water?	
Central or Distributed	i.e. single plant room or smaller local boilers
If central, common flue	i.e. do all the boilers run into a single large flue, or multiple small flues







Height of flue?	Take a picture
	Short - <1m (i.e. similar to domestic boiler length of flue) Medium — 1m to 2m (small to medium commercial boiler size of flue) Tall — >3m (for larger boilers)
Boiler age	
Boiler manufacturer	
Boiler model	
Boiler Rating (kW output)	
Insert picture of rating plate Serial Number 32217 Model Number Shellbol Mk.II Output 3,000 kg/h Design pressure 19 bar Maximum working pressure Hydraulic test pressure 28.5 bar Date of test 26/03/91 Design standard BS EN 12953 Class 1 Inspection authority British Engine Manufactured by Boilermakers Ltd.	Take a picture – includes info on boiler age, manufacturer, model, rating.
Boiler condition	(fair, poor, excellent etc.)
Supply fan? Variable speed?	(Sending air into boiler)
Boiler control system	Advanced (digital, PC) or manual?
Air Conditioning?	If so is it used – at what times of year and how frequently?
Local Heaters?	Standalone heaters around the school?
Are these used?	(e.g. in sports hall)
If yes, what kind?	Convection (warm air blower), radiant?
Fuel source	Gas or electric
Flue system	I.e. flue to outside building?
Control system	Simple, or advanced (e.g. tied to PC)
Maintenance Regularity	







Ventilation	
Form	i.e. centralised (air handling units), passive (windows)
If windows then	Do any of the classroom windows which are regularly opened for ventilation or cooling purposes, front onto pollution sources (i.e. main roads)?
If centralised system then	i.e. air handling units?
An air handling unit; air flow is from the right to left in this case. Some AHU components shown are 1 - Supply duct 2 - Fan compartment 3 - Vibration isolator ('flex joint') 4 - Heating and/or cooling coil 5 - Filter compartment 6 - Mixed (recirculated + outside) air duct	Single or multiple?
Fed from boiler or direct fired?	
Filters in place and changed regularly	should have bag and screen filters, changed at least every 6 months or on pressure difference
Air intake location	roof level?
Air intake suitable	clear of other vents, heat sources, extract outputs?
General condition of system	appears in good condition, average, dilapidated?
Extract from classrooms?	
Recirculation of extract air?	If so how much.







Control system	manual, PC (i.e. building management system)
Variable speed supply & extract?	Speed control on internal CO2 basis or temperature?

Hot Water	
Same as above or separate system?	
If separate:	
Gas or electric?	
Central or local?	i.e. one large central system or lots of small local water heaters
Control system?	i.e. timer, thermostat?
Well insulated?	must be greater than 25mm, ideally around 50mm on tank and pipework

Kitchen	
Extract system in place?	most likely extract from e.g. hobs
Extracts to	Should exit to roof
Filtered?	Should have local filters for great if above hobs
Control System	Always on? On timed control?

Internal Conditions	
Incidence of overheating	Occasional/regular/severe + temperature
Fresh Air	Does it feel "stuffy"? Need more fresh air?
Green plants within building?	If so, where?
Damp or mould present?	If so, where and to what extent?

Comments			







STAKEHOLDER DISCUSSION POINTS:

1)	Is there anything you would like to add or comment on regarding our recorded observations? Where do children spend time outside, during breaks, PE, queuing, off-site? Differ by age groups?
2)	Any comments on recent trends/ issues regarding travel to school? Travel patterns of children and parents etc.
3)	What do you feel are likely to be key sources of emissions in and around the school?
4)	Where do you feel exposure to poor air quality is greatest in and around to school?
5)	Key initiatives already underway to promote sustainable travel and reduce emissions? Which have worked well? Which haven't?
6)	What more could the school do to lessen incidents of exposure and reduce sources of emissions?
7)	Based on the toolkit of measures, and the findings of the observations and analysis, what are the top 3 measures you would prioritise for the school?
8)	What sources of funding do you feel may be available to contribute towards localised schemes to address poor air quality at the school?
9)	Is there any planned growth at the school (in terms of number of pupils or the school building/grounds?
10)	Are there any notable committed developments planned in the local area?
11)	To what extent do you feel issues relating air quality are well understood by the children, parents, teachers, local community, borough officers and decision makers?
12)	Are you aware of the air quality related lesson materials available?
13)	Any other activities or behaviours not observed today you would wish to highlight?





14) Can you provide us with a copy of the deliveries log for the week of the audit?



STAKEHOLDER FEEDBACK NOTES:







Appendix C – Engagement Material

Supporting material for Air Quality related lessons

Bespoke material for each school is provided to add value to lessons with a focus on air quality and the environment, including:

- Map of air pollution at the school;
- Pie charts summarising the type of traffic near the school and how much air pollution is produced by which vehicles.

For example, this information could be used in conjunction with LSx Part 2: Investigating Air Quality whereby the objectives are listed as:

- Collecting scientific evidence
- Carrying out fieldwork investigations
- Making a labelled field sketch

The bespoke air quality modelling outputs for each school can add value to the lesson plan by being used to summarise the 'baseline' conditions prior to any measures being implemented and to identifying areas to target fieldwork investigations.

The pie charts illustrating the type of traffic near the school and how much air pollution is produced by which vehicles can contribute towards LSx Part 4: Action Planning whereby pupils learn about:

- How decisions and actions can affect the quality of people's lives
- Different ways in which people can improve their environment
- How to present a persuasive argument
- To make real choices and decisions

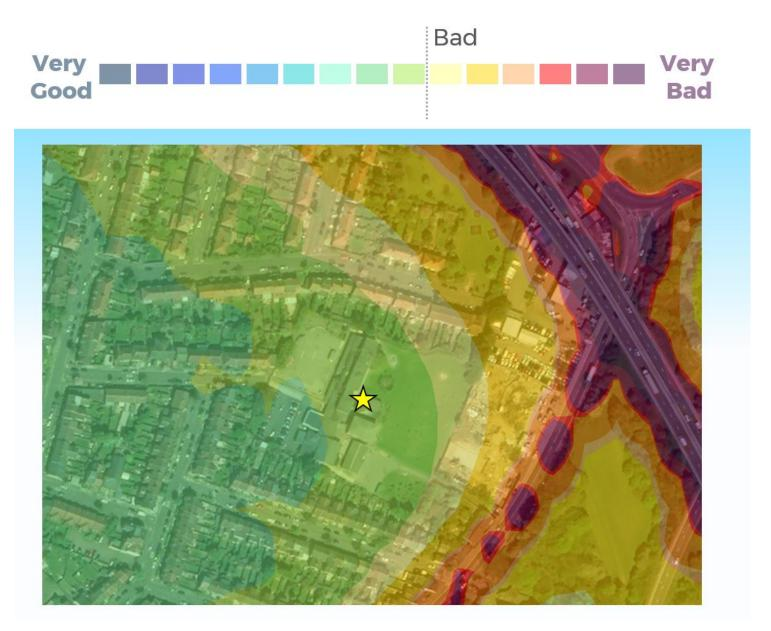
An understanding of how you travel to / from school (as well as other non-school related journeys) and the impacts it has on air quality can provide them with knowledge to travel via active means i.e. walking, scooting and cycling where possible.

The above can be linked to the National Curriculum, namely Science, Geography, PSHE / Citizenship and English Speaking and Listening. It is recommended that these lessons / materials are delivered by teaching staff as part of wider initiatives, such as National Clean Air Day.

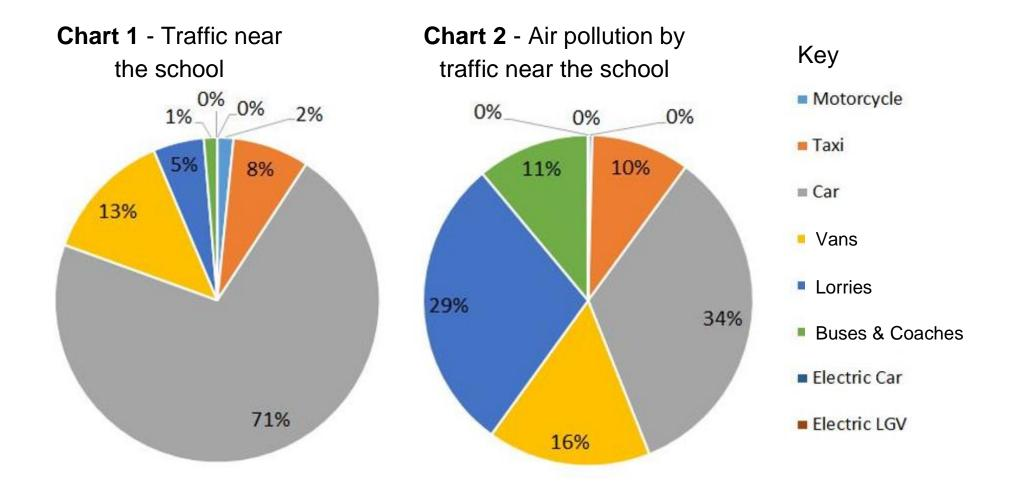
Relevant Links:

- LSx: http://www.lsx.org.uk/get-involved/schools/
- National Clean Air Day: https://www.cleanairday.org.uk/
- London Curriculum: https://www.anewdirection.org.uk/what-we-do/london-curriculum

Oakdale Junior School



Oakdale Junior School



Contact <u>x@london.gov.uk</u> to receive the accompanying PowerPoint slides for your school.



Introduction to air pollution (20-30 minutes)

- Interactive presentation highlighting the issue of poor air quality, the causes, the impacts, and the types of measures that can have a positive impact on reducing poor air quality.
- Suitable for KS1 and KS2, with supplementary points for KS2.
- Use the discussion questions on each slide to encourage the children to volunteer their own ideas.
- Then reveal the answers, see if they got them all, and explain any they may have missed.



KS1/KS2

- It can be hard to describe can't it?
- It is made up of fumes (gas or smoke) and dust in the air.
- · Sometimes you can see it or smell it.
- They are made up of gases, and tiny particles too small to see with the human eye.

KS2

- Nitrogen Dioxide (fumes/ gases)
- 'Particulate matter' or PM. The two main types are PM₁₀ and PM_{2.5}.
- Really small particles you could fit 40 PM_{2.5}.particles across the width of a human hair.



KS1/KS2

- Factories
- Power stations
- Boilers heating houses, businesses, the school
- · Chemicals from cleaning products etc.
- Transport produces a lot of pollution:
 - o Cars, Taxis,
 - o Lorries, Buses
- Large vehicles like lorries and buses cause a lot of pollution.

KS2

- Diesel vehicles are bad as they produce more Nitrogen Dioxide and Particulate matter'.
- Lorries, buses, and vans and taxis are often diesels.



KS1/KS2

- Cough
- Breathing difficulties
- Asthma makes it harder for people with asthma to breath
- Makes us ill
- May need to see the doctor or go to hospital
- So it's a real problem we need to something about.

Where do you think you are most exposed to poor air quality?





KS1/KS2

- Can anyone tell me what this image is?
- It's our school point out features like the playground and main roads to get bearings.
- Based on what we've talked about, and what the causes of air pollution are, which place do you think is most polluted by show of?
 - A
 - о В
 - o C

KS1/KS2

- Explain the bar along the top shows that areas in blue or green are good, areas in yellows/orange/red/purple are more polluted
- Well done to everyone who got it right
- Explain it's because all the traffic on the main roads is a major source of the pollution

KS1/KS2

- We've seen what a big part transport plays in air pollution, so let's think about how we travel to school
- Show of hands
- Which is best in terms of air pollution?
- · Why?



KS1/KS2

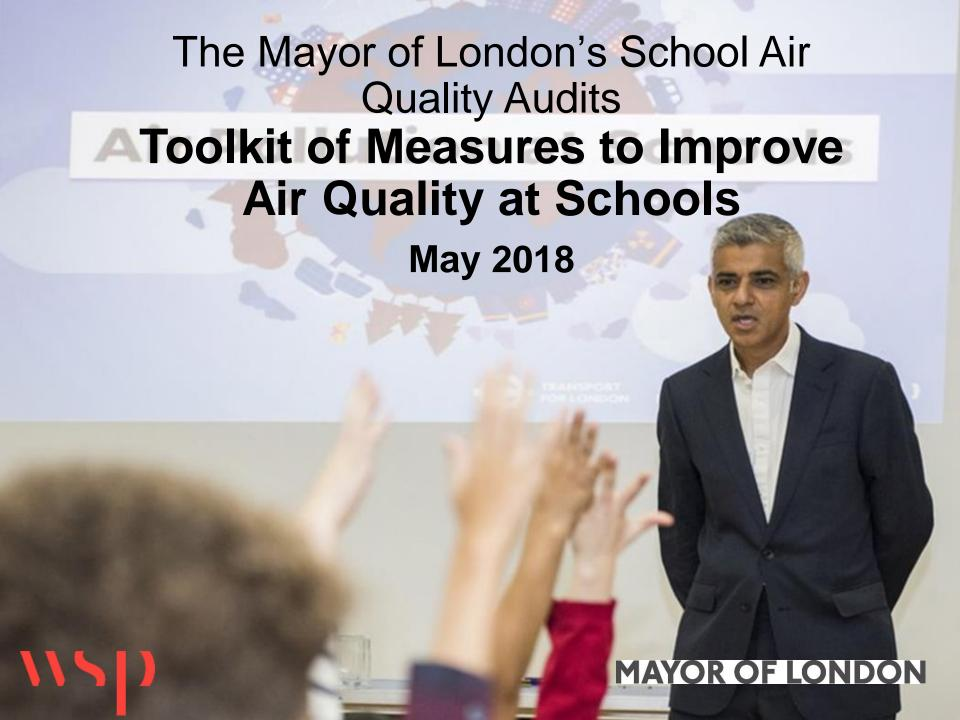
- Key in the ignition = stopping engine idling (where people leave the engine running when parked).
- More travel by walking, scooting, cyclingor public transport
- Though we know some people may need to travel by car
- Electric cars
- Planting trees to capture and absorb some pollution (particulates)



KS1/ KS2

- Themselves
- Class mates
- Teachers
- Family
- · Wider community
- The Council
- The Mayor
- Transport for London
- The Government
- ·everyone has a part to play

Appendix D – Toolkit of Measures to Improve Air Quality at Schools



Summary of Measures

1. HI	GHWAY MEASURES
Α	Anti-idling
A1	Fines
A2	Campaigns, including driver engagement
A3	Information signage
В	Reducing traffic flow
B1	'School Streets'
B2	Collapsible bollards
В3	'Play Streets' (temporary measure)
B4	Road closure
B5	Filtered permeability
B6	One-way streets/ No entry restrictions
	ULEV-only streets
В8	Width restriction (e.g. 7ft)
В9	Environmental weight limit signs
B10	Reallocate roadspace
B11	Weight restrictions
С	Smoothing traffic flow/speed
C1	Modify traffic calming
C2	Optimise traffic signals
C3	Junction improvements
D	Reducing drop-off activity
D1	Public Space Protection Orders
D2	School Keep Clear markings
D3	Double/single yellow lines
D4	Improve enforcement of restrictions
E	Improved pedestrian and cyclist
_	environment
E1	Improved pedestrian environment - footway
L'	widening, kerb build-outs
E2	Improved crossing facilities on desire lines
E3	Traffic calming
E4	Improve Visibility of the School
E5	Cycle hangers
F	Promote a switch to low emission vehicles
F1	Ultra-low Emission Zone (ULEZ) & Low
F1	Emission Zone (LEZ)
F2	Comprehensive charging provision for ULEVs

G	Parking/loading
G1	Identify a Park & Stride site
G2	Remove or relocate parking/ loading bays
GZ	and/or amend restrictions
G3	Introduce kerb blip loading restrictions
G4	Enforce parking restrictions
G5	Additional parking charges for more polluting
GS	vehicles
G6	Introduce or amend CPZ restrictions around
Go	school to restrict non-residents parking
G7	Parking rationalisations with ULEV car clubs
Н	Buses
H1	Bus stop relocation
H2	Low emission buses
ı	Freight and Deliveries
11	Engage with local businesses to reduce
11	freight/ delivery emissions
12	Promote low emission vehicles for freight and
12	deliveries
13	Delivery Servicing Plans (DSPs) for new
13	developments
14	Re-time Borough commercial waste collection
J	Construction
J1	Planning conditions to reduce impacts of
JI	freight traffic
J2	Managing the impact of dust and emissions
JZ	during construction and demolition
	Retrospective discussions with already
J3	permitted developments to lessen the impacts
	permitted developments to lessen the impacts
J4	Non-Road Mobile Machinery Audit
K	Planning Policy and Strategy
	Healthy Streets approach, sustainable
K1	transport and roadspace reallocation from
	vehicular traffic
L	Green Infrastructure
L1	Green screens
1.0	Trees, shrubs, planters
L2	rices, siliabs, planters

L4 Pocket parks

2. S	CHOOL SITE MEASURES
M	School Grounds
M1	Additional scooter/ cycle parking
	Staff car parking
	Anti-idling for deliveries
M4	Re-timing for deliveries
	Reduce number of deliveries, staff/visitor
M5	vehicle trips and/or use more sustainable
	modes
M6	Relocate pedestrian entrances
_	Green screens
M8	Trees/ shrubs/ planters
M9	Green spaces
M10	Pupil & staff cycle parking
M11	Reduced waiting times to enter school grounds
M12	Relocate playgrounds and free flow spaces
M13	Co-ordinate start/ finish times with nearby
IVII3	schools
1111	Reconsider playground layouts to reduce
M14	exposure
M15	Sheltered waiting areas for parents/ guardians
Soh	l ool Building
N	
	School boilers/ heating
N1	Upgrade aging boilers
N2	Install Optimising Compensator Control
NO	System for School Boilers
N3	Boiler flues and extraction equipment
N4	Reducing over-heating and tackling heat gain
N5	Replace aging radiators
0	Improve product choice (e.g. cleaning products)
	Improve product choice (e.g. cleaning
01	products)
	Regular service & maintenance of
Р	appliances and equipment
	Regular service & maintenance of appliances
P1	and equipment
Q	Improve school building insulation
Q1	Improve school building insulation
Q2	Upgrade windows
	Replace temporary classrooms with
Q3	permanent structures
Q4	Green Roofs
S	Ventilation / Air Filtration
S1	Installation of Air Conditioning Units
S2	Introduce Air Filtration Systems
S3	Install HEPA Filters in Air Handling Units
S4	Other air filtration systems - air purifiers
54	
9	
S	Other
S	Air quality monitoring and information provision eco-monitors and walking route maps.

	EHAVIOURAL MEASURES
T1	Attain improved STARS accreditation status,
11	ultimately Gold status.
T2	Promote cleaner walking routes to school
Т3	Promoting Park & Stride
T4	Promoting car sharing
T5	Walking Route Maps / Leaflets
T6	Parent and Public Workshops
T7	Prepare 'Welcome Packs' for new pupils / parents
T8	Deliver Air Quality focused lesson/s to children
T9	Awareness raising session amongst staff
T10	Daily monitoring of London Air website/ app
T11	Add Air Quality to Junior Citizenship Scheme
T12	Anti-idling campaign
T13	Attain an improved Award in Healthy Schools
113	London, ultimately a Gold Award
T14	Awareness raising events amongst the wider
117	community
T15	Cycle training and promotional initiatives
T16	Gamification to promote active travel
T17	Restrict or reduce personal deliveries
T18	CPD supporting teachers subject knowledge
110	on air quality
	Walking Buses

WIDER MEASURES Targeted scrappage scheme for polluting vehicles entering London Reform Vehicle Excise Duty Promote a transition to electric heating and heat pumps Reform Buildings Regulations to promote heat pumps Jero emission zones

Highway Measures

			ose	Asse	essme	ent Cri	teria	Wider Benefits							Suitability					
A.) Air quality assessments and context plan				ıt													S			
preparation				her					ort					ηt			ive			
B.) Fieldwork – complete audit templates with input				/en					dsι					mei	S		ect			
from	the school and borough officers (air quality,	S	ē.	oro.			ort		trar		/			ıuo.	ost	g	objectives			<u>ia</u>
scho	ol travel, transport planning). Use Toolkit as	Ç	ınsı	mp		<u>£</u>	ddr	>-	ole	ity	/ac	ion	>	nvir	g G	sin		S	SS	a trial
refer	ence.	Пo	(po	ty I	+	liq	Ĭ.	safety	nak	neu	priv	uct	rsit	g e	atir	rai	H	ad	Roads	ō
C.) F	Review findings and identify key issues, sources	Reduce Sources	Reduce Exposure	Potential Air Quality Improvement	Cost	Deliverability	Stakeholder Support	o Si	Promotion of sustainable transport	Visual amenity	Security, privacy	Noise reduction	Biodiversity	Improved learning environment	Reduced operating costs	Awareness raising	Support STARS and HSL	Main roads	r R	Suitability for
of en	nissions and causes of exposure	on	nce	Ø	0	eliv	덛	Road	sns	sua	curi	se	Sioc	əarı	d o	en.	3 S	/aii	Minor	pilli
D.) lo	dentify measures from the Toolkit to address	Şeq	edı	Air		Δ	¥e	22	ο r	Vis	Sec	Noi	ш	od le	aor	wai	TAI	2	Σ	uita
these	e issues, informed by the audit findings	"	~	ial			Sts		tior					ove	edı	Ą	rt S			S
E.) lo	dentify funding sources and task owners			ent					mo					npr	R		odo			
	stablish an approach to monitoring the			Pot					Pro					ı			Sup			
effec	tiveness of measures																•,			
1. HI	GHWAY MEASURES (Key Stakeholder: Boro	ugh/	TfL)																	
Α	Anti-idling																			
A1	Fines	Χ		L	L	L	Η										Χ	Υ	Υ	Υ
A2	Campaigns, including driver engagement	Χ		L	L	L	Ι										Χ	Υ	Υ	Υ
А3	Information signage	Χ		L	L	L	Н										Χ	Υ	Υ	Υ
В	Reducing traffic flow																			
B1	'School Streets'	Χ		L	М	М	М	Χ											Υ	Υ
B2	Collapsible bollards	Χ		L	L	М	М	Χ											Υ	Υ
В3	'Play Streets' (temporary measure)	Χ		L	L	S	Н	Χ	Χ							Χ			Υ	Υ
B4	Road closure	Х	Χ	Н	L-M	S-M	L-M												Υ	Υ
B5	Filtered permeability	Χ		М	М	М	L	Χ	Χ										Υ	Υ
В6	One-way streets/ No entry restrictions	Х		М	L-H	S-M	М	Χ	Χ										Υ	Υ
В7	ULEV-only streets	Х		М	М	М	L		Χ										Υ	Υ
В8	Width restriction (e.g. 7ft)	Χ		L	L	S	М												Υ	
В9	Environmental weight limit signs	Χ		L	L	S	М												Υ	
B10	Reallocate roadspace	Х		М	Н	L	М		Χ									Υ	Υ	
B11	Weight restrictions	Χ		М	L	М	М	Χ											Υ	
С	Smoothing traffic flow/speed																			
	Modify traffic calming	Χ		L	М	S	Н											Υ	Υ	
C2	Optimise traffic signals	Χ		L	L-M	S-M	М											Υ	Υ	Υ
C3	Junction improvements	Х		L	М-Н	M-L	L											Υ	Υ	
D Reducing drop-off activity																				
	Public Space Protection Orders	Χ		L	М	М	М	Χ										Υ	Υ	
D2	School Keep Clear markings	Х		L	L	S	М-Н	Χ										Υ	Υ	
	Double/single yellow lines	Χ		L	L	S	М	Χ										Υ	Υ	
D4	Improve enforcement of restrictions	Х		L	L	S-M	М	Χ										Υ	Υ	

Highway Measures

1. HI	IGHWAY MEASURES (Key Stakeholder: Boro	ugh/	TfL)													
Е	Improved pedestrian and cyclist environment															
E1	Improved pedestrian environment - footway widening, kerb build-outs	Χ	Х	L	L-M	S-M	Н	Х	Х					Υ	Υ	Υ
E2	Improved crossing facilities on desire lines		Χ	L	L-M	S-M	Н	Χ	Χ					Υ	Υ	Υ
E3	Traffic calming	Χ		L	L-M	S-M	Н	Χ	Χ					Υ	Υ	Υ
E4	Improve Visibility of the School	Χ		L	L	S	Н	Χ						Υ	Υ	
E5	Cycle hangers	Χ		L	L-M	S	М		Χ				Χ	Υ	Υ	
F	Promote a switch to low emission vehicles															
F1	Ultra-low Emission Zone (ULEZ) & Low Emission Zone (LEZ)	Χ	Х	Н	Н	М	М		X					Υ	Υ	
F2	Comprehensive charging provision for ULEVs	Х		L	М	М	М		Χ					Υ	Υ	Υ
G	Parking/loading															
G1	Identify a Park & Stride site	Χ		L	L	М	М									Υ
G2	Remove or relocate parking/ loading bays and/or amend restrictions	Χ		М	L	S-M	М							Υ	Υ	
G3	Introduce kerb blip loading restrictions	Χ		Г	Г	S	М							Υ	Υ	
G4	Enforce parking restrictions	Χ		L	L	S	М	Χ						Υ	Υ	
G5	Additional parking charges for more polluting vehicles	Χ		М	М	М	L							Υ	Υ	
G6	Introduce or amend CPZ restrictions around school to restrict non-residents parking	Χ		М	М	М	٦	Х						Υ	Υ	
G7	Parking rationalisations with ULEV car clubs	Χ		L	М	L	L		Χ					Υ	Υ	
Н	Buses															
H1	Bus stop relocation	Χ		М	М	М	L							Υ		
H2	Low emission buses	Χ		Н	Н	М	М							Υ		



Highway Measures

1. H	GHWAY MEASURES (Key Stakeholder: Boro	ugh/	TfL)															
ı	Freight and Deliveries																	
11	Engage with local businesses to reduce freight/ delivery emissions	Х		М	L	М	L	X								Υ		
12	Promote low emission vehicles for freight and deliveries	Х		М	L	М	Г		Χ							Υ		
13	Delivery Servicing Plans (DSPs) for new developments	Х		L	L	М	L									Υ	Υ	
14	Re-time Borough commercial waste collection	Х		L	М	М	М									Υ	Υ	
J	Construction																	
J1	Planning conditions to reduce impacts of freight traffic	Х		М	L	М	L		Х							Υ		
J2	Managing the impact of dust and emissions during construction and demolition	Х	Х	L	L	S	М								X	Υ		
J3	Retrospective discussions with already permitted developments to lessen the impacts	Х		М	L	L	L		X							Υ		
J4	Non-Road Mobile Machinery Audit	Χ		L	L	S	М					Χ						
K	Planning Policy and Strategy																	
K1	Healthy Streets approach, sustainable transport and roadspace reallocation from vehicular traffic	X	Х	Н	Н	L	L		X							Υ	Υ	
L	Green Infrastructure																	
L1	Green screens		Χ	L	L	S	Н			Χ	Χ					Υ	Υ	
L2	Trees, shrubs, planters		Χ	L	L	S-M	М			Χ						Υ	Υ	
L3	Green Gateways		Х	L	L	S	Н			Χ						Υ	Υ	
L4	Pocket parks		Χ	L	М	S-M	Н									Υ	Υ	



School Site Measures: school grounds

2. S	CHOOL SITE MEASURES (Key Stakeholder: \$	Scho	ol/ B	orou	gh)													
M	School Grounds																	
M1	Additional scooter/ cycle parking	Χ		L	L	S	Н		Χ							Χ		
M2	Staff car parking	Χ		L	L	М	L		Χ									
М3	Anti-idling for deliveries	Χ		L	L	S	Η											
M4	Re-timing for deliveries	Χ		L	L	S	М	Χ										
	Reduce number of deliveries, staff/visitor																	
M5	vehicle trips and/or use more sustainable	Χ		L	L	M	M		Χ									ĺ
	modes																	
M6	Relocate pedestrian entrances		Χ	L	L	S	М											
M7	Green screens		Χ	L	М	M	М			Χ	Χ		Χ					
M8	Trees/ shrubs/ planters			L	L-M	М	Н						Χ		Х		İ	
M9	Green spaces		Χ	L	L	S	Н											
M10	Pupil & staff cycle parking	Χ		L	L	S	Н		Χ							X		
M11	Reduced waiting times to enter school grounds		Х	L	L	S	Н		Х									Υ
M12	Relocate playgrounds and free flow spaces		Χ	М	М-Н	М	М				Χ	Χ						
M13	Co-ordinate start/ finish times with nearby schools	X	Х	L	L	Ø	L	Χ										
M14	Reconsider playground layouts to reduce exposure		Х	L	L	S	М											
M15	Sheltered waiting areas for parents/ guardians	Х	Х	L	L	S	М		X									



School Site Measures: school building

2. SCHOOL SITE MEASURES (Key Stakeholder:			ol/ B	oroug	gh)											
Sch	ool Building															
	School boilers/ heating															
N1	Upgrade aging boilers	Х		L	L-H	S-M	М-Н						Χ			
N2	Install Optimising Compensator Control System for School Boilers	Х		L	L	S	Н						Х			
N3	Boiler flues and extraction equipment		Х	L	L	S	М									
N4	Reducing over-heating and tackling heat gain	Χ		L	L-M	S	Н					Χ	Х			
N5	Replace aging radiators	Χ		L	М	S-M	М					Χ	Χ			
0	Improve product choice (e.g. cleaning products)															
01	Improve product choice (e.g. cleaning products)	Х	Х	L	L	S	Н									
Р	Regular service & maintenance of appliances and equipment															
P1	Regular service & maintenance of appliances and equipment	Х		L	L	Ø	Н									
Q	Improve school building insulation															
Q1	Improve school building insulation	Χ		L	L-M	S-M	М-Н			Χ		Χ	Χ			
Q2	Upgrade windows		Χ	L	L-H	S-M	М-Н			Χ		Χ	Χ			
Q3	Replace temporary classrooms with permanent structures	Х		L	Н	M-L	М					Χ	х			
Q4	Green Roofs		Χ	L	М	М	M		Χ		Χ					
S	Ventilation / Air Filtration															
S1	Installation of Air Conditioning Units		Χ	L	L-H	S-M	М-Н					Χ				Ш
S2	Introduce Air Filtration Systems		Χ	L	М	M	M					Χ				Ш
S3	Install HEPA Filters in Air Handling Units		Χ	L	L	S-M	М					Χ				
S4	Other air filtration systems - air purifiers		Χ	L	L-M	S-M	М					Χ				
S	Other															
S1	Air quality monitoring and information provision eco-monitors and walking route maps.	Х	Х	L	L	S	Н							Χ		



Behavioural Measures

3. BI	EHAVIOURAL MEASURES (Key Stakeholder:	Scho	ool/ E	Borou	gh)											
T1	Attain improved STARS accreditation status, ultimately Gold status.	Х		L	L	S-M	Ι						Х			
T2	Promote cleaner walking routes to school	Χ	Χ	L	L	S	Н		Χ				Χ	Χ		
Т3	Promoting Park & Stride	Χ		L	L	S-M	Н		Χ				Χ	Χ		
T4	Promoting car sharing	Χ		L	L	S	Н		Χ					Χ		
T5	Walking Route Maps / Leaflets		Χ	L	L	S	Н		Χ				X	X		
T6	Parent and Public Workshops	Χ	Χ	L	L	S	Н						X	X		Υ
T7	Prepare 'Welcome Packs' for new pupils / parents	Χ	Х	L	L	S	Н	Χ	Х				Х	X		Υ
Т8	Deliver Air Quality focused lesson/s to children	Χ	Х	L	L	S	Η						Х	X		Υ
T9	Awareness raising session amongst staff	Χ	Χ	L	L	S	Н						X			
T10	Daily monitoring of London Air website/ app	Χ	Χ	Ш	L	S	Н					Χ	X			
T11	Add Air Quality to Junior Citizenship Scheme	Χ	Χ	L	L	S	Н						X			
T12	Anti-idling campaign	Χ		L	L	S	Н						X	X		
T13	Attain an improved Award in Healthy Schools London, ultimately a Gold Award	Χ	Х	L	L	S-M	Η						X	X		
T14	Awareness raising events amongst the wider community	Χ	Х	L	L	S-M	М						Х			
T15	Cycle training and promotional initiatives	Χ		L	L	S	М	Χ	Х					Χ		
T16	Gamification to promote active travel	Χ		L	L-M	М	М		Χ					Χ		
T17	Restrict or reduce personal deliveries	Χ		L	L	S	М									
T18	CPD supporting teachers subject knowledge on air quality	Х	Х	L	L	S-M	М						X	X		
T19	Walking Buses	Χ		L	L	S	М		Χ				X	Χ		

Wider Measures

4. W	IDER MEASURES (Key Stakeholder: Borougl	t)												
V1	Targeted scrappage scheme for polluting vehicles entering London	Χ		Ι	Η	L	L							
V2	Reform Vehicle Excise Duty	Χ		Н	М	L	L							
I V.3	Promote a transition to electric heating and heat pumps	Χ		Н	М	Г	L							
V 4	Reform Buildings Regulations to promote heat pumps	Х		М	М	L	L							
V5	Zero emission zones	Χ	Χ	Н	Н	L	L							

Other formats and languages

For a large print, Braille, disc, sign language video or audio-tape version of this document, please contact us at the address below:

Greater London Authority City Hall The Queen's Walk More London London SE1 2AA

Telephone **020 7983 4000 www.london.gov.uk**

You will need to supply your name, your postal address and state the format and title of the publication you require.

If you would like a summary of this document in your language, please phone the number or contact us at the address above.